

Zoning & Planning Committee <u>Agenda</u>

REVISED

City of Newton In City Council

Thursday, August 13, 2020

7:00 PM

The Zoning and Planning Committee will hold this meeting as a virtual meeting on Thursday, August 13, 2020 at 7pm. To view this meeting using Zoom use this link: <u>https://us02web.zoom.us/j/87091014000</u> or call 1-646-558-8656 and use the following Meeting ID: 870 9101 4000.

Items Scheduled for Discussion:

#322-20 Appointment of Eliza Datta to the Conservation Commission <u>HER HONOR THE MAYOR</u> appointing Eliza Datta, 40 Homer Street, Newton, as the Affordable Housing representative member of the COMMUNITY PRESERVATION COMMITTEE for a term to expire on July 31, 2022. Ms. Datta will complete Mr. Peter Sargent's term which ends on July 31, 2022. (60 days: 09/21/2020)

Public Hearing

#287-20 Rezoning of Takings to Public Use <u>DIRECTOR OF PLANNING</u> requesting change of zone to Public Use for portions of land located at 23 Parkview Avenue (currently MR1) acquired in 2016 for the expansion of Cabot School, and at 300 Hammond Pond Parkway, known as Webster Woods, (currently SR1) acquired in 2019 for open space use and conservation purposes. Zoning & Planning Held 8-0 on 06/29/2020

#88-20 Discussion and review relative to the draft Zoning Ordinance <u>DIRECTOR OF PLANNING</u> requesting review, discussion, and direction relative to the draft Zoning Ordinance.

The location of this meeting is accessible and reasonable accommodations will be provided to persons with disabilities who require assistance. If you need a reasonable accommodation, please contact the city of Newton's ADA Coordinator, Jini Fairley, at least two business days in advance of the meeting: <u>jfairley@newtonma.gov</u> or (617) 796-1253. The city's TTY/TDD direct line is: 617-796-1089. For the Telecommunications Relay Service (TRS), please dial 711.

Zoning and Planning Held 8-0 on 07/16/2020

- **#323-20** Reappointment of Jeffrey Zabel to the Conservation Commission <u>HER HONOR THE MAYOR</u> reappointing Jeffrey Zabel, 54 Oak Avenue, West Newton, as a regular member of the CONSERVATION COMMISSION for a term to expire on May 31, 2023. (60 days: 09/21/2020)
- **#324-20** Reappointment of Susan Lunin to the Conservation Commission <u>HER HONOR THE MAYOR</u> reappointing Susan Lunin, 22 Shaw Street, Newton, as a regular member of the CONSERVATION COMMISSION for a term to expire on May 31, 2023. (60 days: 09/21/2020)
- **#325-20** Reappointment of Kathryn Cade to the Conservation Commission <u>HER HONOR THE MAYOR</u> reappointing Kathryn Cade, 195 Islington Road, Auburndale, as a regular member of the CONSERVATION COMMISSION for a term to expire on July 31, 2023. (60 days: 09/21/2020)
- **#326-20 Reappointment of Judith Hepburn to the Conservation Commission** <u>HER HONOR THE MAYOR</u> reappointing Judith Hepburn, 132 Stanley Road, Waban, as a regular member of the CONSERVATION COMMISSION for a term to expire on May 31, 2023. (60 days: 09/21/2020)
- **#327-20** Reappointment of Ellen Katz to the Conservation Commission <u>HER HONOR THE MAYOR</u> reappointing Ellen Katz, 31 Williams Street, Newton Upper Falls, as a regular member of the CONSERVATION COMMISSION for a term to expire on May 31, 2023. (60 days: 09/21/2020)

It is the Chair's Intention to entertain a motion to vote No Action Necessary on the following one (1) item:

Referred to Zoning & Planning and Public Safety Committees

#301-20 Request for a discussion on the impact of outdoor fuel burning <u>COUNCILORS KELLEY, CROSSLEY, LEARY, NORTON, WRIGHT, MALAKIE, DOWNS,</u> <u>AND BOWMAN</u> requesting a discussion with the Planning Department, Fire Department, and Sustainability Team on the impacts of fuel-burning outdoor fireplaces, chimneys, fire pits, pizza ovens, etc., including setback and maximum lot coverage requirements, air quality/pollution, and fire protection in relation to permitting, zoning enforcement, fire code, and Newton's Climate Action Plan.

Respectfully Submitted,

Deborah J. Crossley, Chair



Ruthanne Fuller

Mayor

City of Newton, Massachusetts

Office of the Mayor

Telephone (617) 796-1100 Fax (617) 796-1113 TDD/TTY (617) 796-1089

Email rfuller@newtonma.gov

July 17, 2020 David A. Olson, CMC Newton, MA 02459 Newton City Clerk Honorable City Council RECEIVE PM L:

Newton City Hall 1000 Commonwealth Avenue Newton, MA 02459

To the Honorable City Councilors:

I am pleased to appoint Eliza Datta of 40 Homer Street, Newton as the Affordable Housing representative member of the Community Preservation Committee. Her term of office shall expire on July 31, 2022 and her appointment is subject to your confirmation. Ms. Datta will complete Mr. Peter Sargent's term which ends on July 31, 2022.

Thank you for your attention to this matter.

Warmly,

Fuller

Ruthanne Fuller Mayor

#322-20

Newton, MA Boards & Commissions

Application Form

Eliza E Datta First Name Middle Initial Last Name Email Address Image: Comparison of the second secon	Suite or Apt MA State	02459 Postal Code
First Name Middle Initial Last Name Email Address 40 Homer Street Home Address Newton Dity	МА	Annual and a second sec
Email Address 40 Homer Street Home Address Newton City	МА	Annual and a second sec
40 Homer Street Home Address Newton Dity	МА	Annual and a second sec
40 Homer Street Home Address Newton Dity	МА	Annual and a second sec
Home Address Newton Sity	МА	Annual and a second sec
Newton	МА	Annual and a second sec
City	A CONTRACTOR OF A CONTRACTOR O	Annual and a second sec
	State	Postal Code
₩ard 6		
Primary Phone Alternate Phone		
E3 Development LLC President Job Title		
Which Boards would you like to apply for?		
Newton Housing Partnership: Appointed		
3		

Interests & Experiences

Please tell us about yourself and why you want to serve.

Why are you interested in serving on a board or commission?

I am interested in serving on the board of the Newton Housing Partnership because I support the NHP's mission, and I would like to contribute to Newton's efforts to create housing opportunities for families with a wide range of incomes. As an experienced housing developer with expertise in affordable and mixed-income housing finance and development, I would like to offer my professional experience in support of the City's and the NHP's work to promote more affordable housing options in Newton. Thank you for your consideration.

Eliza_Edelsberg_Datta_-__Resume___2019.pdf

Eliza Edelsberg Datta

40 Homer Street, Newton, MA 02459

tta

Creative developer with a successful track record of permitting, financing, and executing housing and community development projects throughout the Northeast. Experience with partners across public, private, and non-profit sectors.

PROFESSIONAL EXPERIENCE

E3 Development LLC President

Leads a real estate development and advisory company, with a focus on mixed-income housing in urban and other transit-oriented locations.

The Community Builders, Inc., Boston, MA Regional Vice President of Development, New England

2013-2017

2009-2013

2018 – present

Directed real estate development activities for a national housing developer, including project execution and business development. Oversaw a pipeline of 25+ affordable and mixed-income housing development projects in MA and CT, with 1,400 units in the City of Boston. Strong track record of securing financing resources in highly competitive environment.

- Provided strategic direction and oversight to 8-person project management team, which consistently met/exceeded production milestones and corporate income goals.
- Successfully closed/completed 16 projects totaling 1,900 units/\$660M in development.
- Generated pipeline of 10 new projects totaling 1,000+ units/\$500M.
- Negotiated key business terms with partners, lenders/investors, public agencies.
- Advocated with local, state, and national partners on housing policy and funding priorities.
- Developed financing strategies to advance company's mixed-income housing pipeline.

New Boston Fund, Inc., Boston, MA Vice President, Development

Managed real estate development projects for a private equity real estate investment company. Directed development activities for several multi-phased, mixed-income residential projects in Boston with development costs of \$250M. Responsible for maintaining project budgets and schedules; managing relationships with consultants, joint venture partners and public agencies; negotiating business terms that advanced equity investors' interests.

- Led permitting of <u>Parcel 24/One Greenway</u>, a 21-story, 362-unit mixed-income residential project in Boston's Chinatown. Developed innovative financing structure for market-rate and affordable components; secured \$34M in federal/state affordable housing resources.
- Oversaw execution of several phases of <u>Olmsted Green</u>, a 42-acre mixed-income redevelopment on the former Boston State Hospital site with 151 units of affordable rental housing, 287 market-rate condominiums, and 59 units of senior housing.

Phipps Houses, New York, NY Vice President, Asst. Vice President, Project Director

2004-2009

Planned and implemented development projects for New York City's largest non-profit owner and developer of affordable housing. Oversaw a pipeline of projects totaling 1,000+ units of housing with a value of more than \$300M. Directed teams of design, legal, and environmental consultants; secured public approvals and funding for projects; structured, negotiated, and closed complex financial transactions with multiple funding sources.

- Led Phipps Houses team on RFP response, design development, and permitting for <u>Via</u> <u>Verde</u>, an award-winning, 222-unit mixed-income housing project in South Bronx.
- Managed all phases of development for <u>Courtlandt Corners</u>, a 323-unit mixed-use, mixedincome housing development on 2 city blocks in the Melrose neighborhood of the Bronx.

Affirmative Investments, Project Manager, Boston, MA

Provided real estate finance and project management services to non-profit clients on affordable housing, assisted living, and hospital campus projects. Specialized in complex financing structures that combined syndicated equity, grant sources, and debt financing.

Corcoran Jennison Company, Project Director, Boston, MA 2000-2002

Managed real estate projects for a private, full-service development company. Coordinated acquisition, design, permitting activities for \$100 million, 30-acre mixed-use waterfront development in New London, CT that included redevelopment of former naval base.

Abt Associates, Senior Analyst, Cambridge, MA

Provided consulting services and technical assistance to public housing authorities undertaking large-scale redevelopment projects, including guidance on program, master planning, financing structure, and developer procurement.

South Boston Neighborhood Housing, Project Manager, Boston, MA 1995-1997

Managed all phases of development for several affordable housing projects in South Boston, including a \$1 million renovation of historic mixed-use building in the central business district.

Oak Hill Community Development Corp., Americorp Volunteer, Worcester, MA 1994-1995

William Rawn Associates, Architects, Marketing Coordinator, Boston, MA 1993-1994

PROFESSIONAL AFFILIATIONS AND SERVICE

Urban Land Institute, Affordable and Workforce Housing Council

CREW Boston, Member, Housing and Community Development Committee

Citizens Housing and Planning Association (CHAPA), Board Member

EDUCATION

Massachusetts Institute of Technology (1999)

Master of Science in Real Estate Development Master in City Planning Honors: U.S. Dept of Housing and Urban Development Community Development Fellowship

Yale University (1993)

Bachelor of Arts degree in Architecture Honors: Phi Beta Kappa, Magna Cum Laude, Distinction in Architecture

#322-20

1999-2000



Ruthanne Fuller Mayor

City of Newton, Massachusetts

Department of Planning and Development 1000 Commonwealth Avenue Newton, Massachusetts 02459 **#287-20** Telephone (617) 796-1120 Telefax (617) 796-1142 TDD/TIY (617) 796-1089 www.newtonma.gov

Barney S. Heath Director

MEMORANDUM

DATE: August 7, 2020

- **TO:**Councilor Deborah Crossley, Chair, Zoning & Planning CommitteeMembers of the Zoning & Planning Committee
- **FROM:** Barney Heath, Director, Department of Planning and Development Zachery LeMel, Chief of Long Range Planning

RE: #287-20 Rezoning of Takings to Public Use <u>DIRECTOR OF PLANNING</u> requesting change of zone to Public Use for portions of land located at 23 Parkview Avenue (currently MR1) acquired in 2016 for the expansion of Cabot School, and at 300 Hammond Pond Parkway, known as Webster Woods, (currently SR1) acquired in 2019 for open space use and conservation purposes.

MEETING: August 13, 2020

CC: City Council Planning Board Conservation Planning Commission Newton Planning Department – Conservation Office

At the June 29, 2020 ZAP meeting, the Committee motioned to hold a public hearing for the rezoning to public use as the final step in the taking of the following two properties:

- 23 Parkview (Cabot School)
- 300 Hammond Pond parkway (Webster Woods)

Background information on these properties can be found in the June 29, 2020 ZAP memo (Attachment A). In addition, the Planning & Development Board voted unanimously to recommend the approval of these rezonings at their July 6, 2020 meeting, link here:

http://www.newtonma.gov/civicax/filebank/documents/105071/07-06-20%20PD%20Board%20Vote%20Rezoning%20of%20Takings.pdf

The next step is to hold the public hearing for these rezonings at ZAP, which is set for this upcoming meeting (August 13, 2020).

Attachments

Attachment A June 29, 2020 ZAP Memo, #287-20 Rezoning of Takings to Public Use



Ruthanne Fuller

Mayor

RE:

Attachment A

City of Newton, Massachusetts

Department of Planning and Development 1000 Commonwealth Avenue Newton, Massachusetts 02459 **#287-20** Telephone (617) 796-1120 Telefax (617) 796-1142 TDD/TTY (617) 796-1089 www.newtonma.gov

Barney S. Heath Director

MEMORANDUM

DATE: June 26, 2020

- TO:Councilor Deborah Crossley, Chair, Zoning & Planning CommitteeMembers of the Zoning & Planning Committee
- **FROM:** Barney Heath, Director, Department of Planning and Development Zachery LeMel, Chief of Long Range Planning

#287-20 Rezoning of Takings to Public Use <u>DIRECTOR OF PLANNING</u> requesting change of zone to Public Use for portions of land located at 23 Parkview Avenue (currently MR1) acquired in 2016 for the expansion of Cabot School, and at 300 Hammond Pond Parkway, known as Webster Woods, (currently SR1) acquired in 2019 for open space use and conservation purposes.

MEETING: June 29, 2020

CC: City Council Planning Board Conservation Planning Commission Newton Planning Department – Conservation Office

Background Information

23 Parkview (Cabot School)

On March 7, 2016, the City Council voted that the public necessity and convenience required the acquisition by eminent domain of the parcel of land, known as 23 Parkview Avenue ("23 Parkview"). 23 Parkview was acquired under General Law Chapter 79 of the Massachusetts General Laws in the amount of \$1,000,000 (Attachment A).

23 Parkview was taken as part of the expansion of Cabot School to allow for the desired site plan and circulation needed to complete the Cabot Elementary School Project. The acquisition of the property allowed the City to maintain adequate setbacks, provide land area for parking, vehicular and pedestrian site circulation, landscaping, and stormwater systems. Most importantly, the acquisition of this property allowed the City to connect Parkview Avenue to Bridges Avenue, which ultimately allowed for a viable parent drop-off area directly adjacent to one of the main entries to the school. With the taking complete, the City now needs to rezone 23 Parkview from its current zoning of Multi-Residence 1 (MR1) to Public Use (PUB) (Attachment B). The decision to rezone 23 Parkview to PUB is to be consistent with the existing Cabot School parcel zone PUB.

Webster Woods

On December 2, 2019, the City Council voted, upon the recommendation of the Conservation Commission, the Community Preservation Committee and the Mayor, to acquire 17.4 acres of undeveloped woodlands on a portion of a lot located at 300 Hammond Pond Parkway ("300 HPP"), Chestnut Hill, MA Newton Centre, MA 02467; north of state Dept. of Conservation & Recreation Hammond Pond Reservation, abutting City of Newton Webster & Cohen Conservation Areas accessed from Warren & Elgin Streets, Newton Centre, MA 02459 (Attachment C). The parcel was taken in fee by eminent domain, in the amount of \$15,200,000, pursuant to Chapter 79 of the General Law as authorized by Chapter 40C, sec. 8 and Chapter 44B, sec. 5 (e) of the General Law for open space and conservation purposes.

The goal of taking this property is to protect the open space character of this property and ensure public access for passive recreation. With the taking complete, the City now needs to rezone 300 HPP from its current zoning of Single Residence 1 (SR1) to Public Use (PUB) (Attachment D). The decision to rezone 300 HPP to PUB is to be consistent with all other adjacent parcels already zoned PUB. In addition, PUB is the most appropriate zoning designation for conservation parcels as all other City-owned parcels with Conservation Restrictions are also zoned PUB.

Concurrently, City Staff is working to place a Conservation Restriction on 300 HPP, which is a requirement of the CPA funds used to acquire it. To complete the Conservation Restriction the City Council will need to vote on it in the future and will go through ZAP.

Meeting Goal

To proceed with the rezoning of 23 Parkview and 300 HPP the Zoning and Planning Committee must set a public hearing, which is the purpose of taking up this docket item at the upcoming meeting.

Attachments

Attachment A City Council Order – 23 Parkview Avenue
Attachment B 23 Parkview Avenue Zoning Map – Current and Proposed
Attachment C City Council Order – 300 Hammond Pond Parkway (Webster Woods)
Attachment D 300 Hammond Pond Parkway Zoning Map – Current and Proposed



Ruthanne Fuller Mayor

City of Newton, Massachusetts

Department of Planning and Development 1000 Commonwealth Avenue Newton, Massachusetts 02459 **#88-20** Telephone (617) 796-1120 Telefax (617) 796-1142 TDD/TTY (617) 796-1089 www.newtonma.gov

Barney S. Heath Director

MEMORANDUM

DATE:	July 31, 2020
то:	Councilor Deborah Crossley, Chair, Zoning & Planning Committee Members of the Zoning & Planning Committee
FROM:	Barney Heath, Director, Department of Planning and Development Zachery LeMel, Chief of Long Range Planning Cat Kemmett, Planning Associate
RE:	#88-20 Discussion and review relative to the draft Zoning Ordinance <u>DIRECTOR OF PLANNING</u> requesting review, discussion, and direction relative to the draft Zoning Ordinance.
MEETING:	August 13, 2020
CC:	City Council Planning Board John Lojek, Commissioner of Inspectional Services Alissa O. Giuliani, City Solicitor Jonathan Yeo, Chief Operating Officer

Zoning Redesign Website

The Planning Department is pleased to share the link to updated Zoning Redesign website here:

http://www.newtonma.gov/gov/planning/lrplan/zoning_redesign/default.asp

These new webpages focus on providing the latest information on the Zoning Redesign effort since restarting at the beginning of 2020. At the new web pages, you will find upcoming events, latest drafts, frequently asked questions, an overview of the current process and current drafting status, and a detailed timeline of recent progress. The Planning Department will update these web pages throughout the process, so please check back regularly for the latest materials.

The updated website is broken down into four categories:

Home Page (link above)

The home page provides a general overview and introduction to the Zoning Redesign project in the form of an executive summary. In addition, there is a box at the top of the page with links to the most recent updates, information on the next event and how to attend (ZAP meeting, office hours, etc.), and a link to sign-up for regular emails. This area of the home page will provide a single point where anyone can easily access the most up-to-date information on Zoning Redesign and where the City is in the process.

Current Drafting Status (http://www.newtonma.gov/gov/planning/Irplan/zoning_redesign/current/default.asp)

The Current Drafting Status pages are split into two categories. First, the Current Drafting Status main page explains the Zoning Redesign process guiding these latest efforts, which began in 2020, and are set to continue through the end of the City Council term in 2021. This process was originally presented and discussed at ZAP at the February 10, 2020 meeting (see <u>2/10/20 ZAP Memo</u>).

Second, the Current Drafting Status pages are broken down into individual pages for each Article of the draft Zoning Ordinance. This is because the established workflow revolves around an Article-by-Article review. The Current Drafting Status page for each article is formatted around a general summary for that Article that explains its intent and purpose, basic content, and functionality. The latest draft zoning language for each Article will be found on these pages. In addition, each individual Article page has a timeline that starts from when ZAP begins to take up discussion on that Article until ZAP holds a straw vote memorializing its support for the draft zoning language of that given Article. This process timeline will summarize all meeting and events where that specific Article was discussed, including ZAP, public office hours, architect/building focus groups, Planning and Development Board, Neighborhood Area Councils, etc. Links to relevant documents, meeting notes, recordings, and presentations, will also be shared for those looking to dive deeper into the material. Overall, the timeline should allow anyone to understand how and why each Article evolved as it did along this process of review. The link for the Current Drafting Status page of Article 3 can be found here:

http://www.newtonma.gov/gov/planning/lrplan/zoning_redesign/current/article_3.asp

FAQ (http://www.newtonma.gov/gov/planning/lrplan/zoning_redesign/faq.asp)

The frequently asked questions (FAQ) page provides answers to questions that have arisen over the years and will help anyone build a solid foundation for understanding the City's Zoning Redesign efforts. These questions and answers range from general information about zoning, to the Newton specific process, to how the draft Zoning Ordinance specifically addresses the City's housing, environment, and economic goals. This page will be regularly updated by city staff, as necessary.

Past Work (<u>http://www.newtonma.gov/gov/planning/lrplan/zoning_redesign/past_work/default.asp</u>)

Zoning Redesign has been a priority for nearly a decade, beginning with the 2011 Zoning Reform Group Report. The extensive amount of work completed between 2011 and 2019 shapes the work today and can all be found on the Past Work page.

Looking Ahead

Newton's I.T. Department is currently migrating all the City of Newton webpages over to a new platform. The Planning Department will work with I.T. to ensure these new webpages migrate as designed and make necessary revisions to maintain the clearest, most user-friendly, format. City staff will look to utilize new tools that can assist with transparency and community engagement/input for the Zoning Redesign project.



Ruthanne Fuller Mayor

City of Newton, Massachusetts

Department of Planning and Development 1000 Commonwealth Avenue Newton, Massachusetts 02459 **#88-20** Telephone (617) 796-1120 Telefax (617) 796-1142 TDD/TIY (617) 796-1089 www.newtonma.gov

Barney S. Heath Director

MEMORANDUM

DATE:	August 7, 2020
то:	Councilor Deborah Crossley, Chair, Zoning & Planning Committee Members of the Zoning & Planning Committee
FROM:	Barney Heath, Director, Department of Planning and Development Zachery LeMel, Chief of Long Range Planning Cat Kemmett, Planning Associate
RE:	#88-20 Discussion and review relative to the draft Zoning Ordinance <u>DIRECTOR OF PLANNING</u> requesting review, discussion, and direction relative to the draft Zoning Ordinance. Other docket items to be taken up within the context of Zoning Redesign include #30-20, #38- 20, and #148-20
MEETING:	August 13, 2020
CC:	City Council Planning Board John Lojek, Commissioner of Inspectional Services Neill Cronin, Chief of Current Planning Alissa O. Giuliani, City Solicitor Jonathan Yeo, Chief Operating Officer

Reviewing Article 3 – Residence Districts To Date

Zoning & Planning Committee (ZAP)

The latest round of review of the draft Zoning Ordinance began this past March at ZAP. Highlights of the five months of work in Committee include reaffirming the goals and objectives, using detailed case studies to understand how the recommended mechanisms and standards function, and debating on how those recommended mechanisms and standards could be revised to more clearly and simply facilitate the evolution of Newton's residential neighborhoods according to those goals and objectives.

Of course, this latest round of work has taken place in truly unprecedented times. COVID-19 forced all ZAP meetings to move online and required city staff to think of new and creative ways of engaging to ensure that this process is transparent and accessible. Luckily, Committee meeting attendance has only increased since moving online. This is true not only for the public (with regular attendance of 50+ people), but also for non-ZAP City Councilors and the Planning & Development Board. ZAP Committee meetings, when discussing Zoning Redesign, averaged two-thirds of the City Council and the majority of the Planning & Development Board. City staff thank the City Councilors and Boards/Commission

members for their continued involvement and input, which have fully informed the revised Article 3 – Residence Districts draft zoning language shared here (Attachment A).

Additional Engagement & Outreach

In parallel with ZAP Committee meetings, the Planning Department quickly pivoted its engagement & outreach to online as well. Since March, the Planning Department has engaged over 100 residents through bi-weekly public office hours, held four architect and builder focus groups, and participated in numerous one-on-one conversations with various interested parties. Finally, we recently launched an updated Zoning Redesign website that provides all this most recent work, as well as Zoning Redesign work dating back nearly a decade, in a more user-friendly manner. Summaries, and in-depth materials, for all ZAP meeting and additional engagement & outreach events over the last five months can be found on the Current Drafting Status page:

http://www.newtonma.gov/gov/planning/lrplan/zoning_redesign/current/article_3.asp.

Guiding Goals and Objectives for Article 3 – Residence Districts Updates

As previously mentioned, comprehensive efforts on zoning reform (Zoning Redesign) began nearly a decade ago with the Zoning Reform Group (ZRG). From this beginning, the highest organizing principle for Zoning Redesign has been to align Newton's Zoning Ordinance with the *Comprehensive Plan* (2007). Of course, Newton's needs and challenges have evolved since 2007 and the City Council's adopted plans and policy documents following the *Comprehensive Plan* reflect that. This past April the ZAP Committee unanimously reaffirmed the goals and objectives that have informed the revised draft recommendations for Article 3. The recommended mechanisms and standards should always be evaluated on if, and how well, they achieve these goals and objectives:

- Facilitate an increase and diversity of housing opportunities citywide
- Promote economic and environmental sustainability
- Ensure new development, and renovations, respect the physical character and scale of existing neighborhoods and align with adopted visions

Mechanisms and Standards to Achieve the Goals and Objectives

The mechanisms and standards within Article 3 – Residence Districts all work together to facilitate the incremental evolution of Newton's neighborhoods consistent with these goals. The following list of mechanism and standards encompass the primary recommended updates within the latest draft. All changes can be found within Attachment A provided with this memo.

District Dimensional Standards & Allowed Building Types (Sec. 3.1)

The proposed five residence zoning districts (R1, R2, R3, R4 and N) are the foundation for regulation across Newton's neighborhoods and roughly correspond to five of the existing residential districts (SR, SR2, SR3, MR1 and MR2). Taken all together, these district can be viewed as a transect that moves from larger lots/less building types (R1, R2, and R3) to smaller lots/more building types (R4 and N). This typically corresponds with Newton's existing residential development patterns as areas further away from public transit and village centers to areas in much closer proximity to these resources respectively (see Fig 1).

The breakdown of dimensional standards (lot coverage, setbacks, etc.) and allowable building types (House A, Duplex, Small-Multi Use Building, etc.) within each proposed residential districts sets different, but appropriate, prioritization for achieving all the goals and objectives as follows:

Districts	Top Priority	Equal Priority	Priority
R1, R2, R3	Ensure new development, and renovations, respect the physical character and scale of existing neighborhoods and align with adopted visions	Promote economic and environmental sustainability	Facilitate an increase and diversity of housing opportunities
R4, N	Facilitate an increase and diversity of housing opportunities	Promote economic and environmental sustainability	Ensure new development, and renovations, respect the physical character and scale of existing neighborhoods and align with adopted visions

The recommendation of the different districts prioritizes the goals comes from two places. First, the City Council has regularly affirmed, most recently in the Climate Action Plan, that density should be situated near and around village centers and public transit. Second, urban planning and design best practice recommends focusing increased levels of development near areas of resources and amenities. This is often referred to as transit-oriented development (TOD) or <u>15-Minute Neighborhoods</u> where residents can generally take care of their everyday needs within a 15-minute walk of their homes.

Building Types (sec. 3.2)

Generally, the building types remain similar to what was proposed in the previous draft. However, working closely with Current Planning, ISD, and the architects/builders focus group the Planning Department is recommending changes to the dimensional standards for simpler and easier to use regulation. In particular, the building types no longer have minimum and maximum widths and depths. These numbers were not based on Newton's existing buildings, as gathered from the Pattern Book. In addition, city staff believed these to be an example of overregulation because the building type footprint, lot coverage, setbacks, lot frontage, frontage buildout requirements, and standard construction practices all work together to ensure appropriate building proportions.

The simpler recommendation is that each building type be regulated by a maximum building footprint, number of stories, and story height. These simpler regulations also better take into consideration the diverse residential building forms across Newton. There are two exceptions, the Townhouse Section (sec. 3.2.9) and the Small Multi-Use Building (sec. 3.2.12), which have a maximum building width in addition to these simpler regulations. This is because the Townhouse Section must be developed as a series and having a maximum width ensure the sections are primarily oriented towards the street. For the Small Multi-Use Building, the maximum width prevents any development from having an overly long, undifferentiated street wall (See Fig. 2).

Another recommended change to the House A, B, and D building types can be found in the Additional Standards section for each type to further the City Council's goals stated above. Specifically, the Planning Department recommends that new construction of these building types be allowed to have a maximum of two-units, as opposed to a single-unit. Existing House A, B, and D building types may convert into multiple units through the Multi-Unit Conversion (Sec. 3.5.2) regulation, which is discussed later in this memo.

This change would allow, it does not force or require, new construction of these building types to have two-units. Property owners have every right to build or renovate these building types as single-family homes. This would facilitate the advancement of more housing opportunity in building forms that respects the existing physical character and scale of existing neighborhoods because these building types are derived from the residential buildings that make up Newton today (see Fig 3). The table below shows how the maximum building footprints assigned to these building types corresponds to the median footprint size of Newton's existing buildings:

Building Type	e Existing Footprint (median)* Recommended Footprint (maximum	
House A	2,407 sf	2,400 sf
House B	1,371 sf	1,400 sf
House D	2,314 sf	2,300 sf

*Based on data collected through the Pattern Book

Because of this recommendation to allow two-units within the building types listed above, some building type names should be changed for clarity. The Planning Department recommends no change to the number of units allowed in these building types. These are:

Section	Building Type (March 2020)	Building Type (August 2020)
3.2.7	Two-Unit Residence	Duplex
3.2.8	3-Unit Building	Triple Decker
3.2.10	4-8 Unit Building	Small Apartment House

Lastly, for both simplicity and to better align building types with the visions set out in Newton's various adopted plans, the Planning Department recommends the removal Small Shop (sec. 3.2.13) respectively. For the Small Shop, the Planning Department questions why the Zoning Ordinance would encourage new single-story commercial development? Though this form currently exists in Newton, it seems the goals of promoting economic sustainability and increasing housing opportunity warrants new development of this type to have ground floor commercial with residential or office above? Or allow existing buildings that match this form to have an opportunity to build an additional story for residential or office? If so, then this building form is captured in the Shop House (sec. 3.2.11) and is proposed only in the Neighborhood General District immediately adjacent to village centers.

Building Components (sec. 3.3)

Per discussions at ZAP, with city staff, and the architects/builders focus group, the Planning Department recommends updates to building components that allows existing homes to reasonably expand as homeowners needs change and for new development to expand beyond the maximum allowable footprint in a simpler, more predictable, manner. Building Components incorporate the innovative

thinking found in the Current Ordinance *De Minimus* regulation, data on Newton's existing residential massing, and urban design best practice.

What does this mean? The Planning Department recommends that building components that can modestly increase footprint, Side Wing (sec. 3.3.2.F) and Rear Addition (sec. 3.3.2.G), on the smaller building types (House A – Duplex) be capped at 25% and for the larger building types (Townhouse Section – Small Multi-Use Building) be capped at 10% beyond the maximum building footprint. 25% for the smaller building types is based on data of existing housing stock, which allows a development with an appropriately sized lot to match the majority of existing structures of that building type. Adding such building components requires available lot coverage and space within the established setbacks, which helps ensure such increases are proportional and only occur on appropriately sized lots. Take House B as an example:

Existing Conditions in Newton			Zoning Code Propos	al	
Building Type	Existing Footprint (median)*	80 th Percentile of Existing House B Footprints	Recommended Footprint per Code (maximum)	25% Increase through Building Components	Building Footprint + Components (maximum)
House B	1,371 sf	1,723 sf	1,400 sf	350 sf*	1,750 sf

*Square footage here refers only to the footprint, not the overall square footage

The above table shows that the draft zoning code allows, through building components for new development of a House Type B, or expansion of an existing one, to match in volume 80% of these similar homes in Newton. The Planning Department recommends the 80th percentile is appropriate because a Committee objective is to promote smaller homes as a part of more environmentally sustainable development patterns. The creation of the Side Wing (sec. 3.3.2.F) and Rear Addition (sec. 3.3.2.G) facilitates this and corresponds with the recommendation to remove the Special Permit allowance to increase the Building Type footprint size. The Planning Department recommends that building components offer a simpler by-right mechanism that offer a greater level of controlled flexibility and predictability then a Special Permit.

Alternative Lot/Building Configurations (sec. 3.5)

Alternative lot and building configurations acknowledge that Newton's neighborhoods have a wide variety of lot shapes and sizes. Each mechanism allows for a different controlled approach to allowing development on these lots in-line with the City Council goals and objectives. The Planning Department recommends adding a purpose & intent statement to each mechanism that links to the goals and objectives. In addition, other key recommendations include:

• Multi-unit conversion (sec. 3.5.2)

Per our discussions at ZAP, a majority of the Committee, additional City Councilors in attendance, and Planning Board members voiced support for Multi-Unit Conversion as a mechanism to incentivize the preservation of Newton's existing building stock and promoting an increase in diverse housing opportunities throughout the city. From this feedback, the Planning Department recommends expanding the allowed building types that can utilize this mechanism (sec. 3.5.2.A). Second, city staff recommend that Multi-Unit Conversions be allowed by-right if creating six residential units or less. To ensure

the exterior of the building is preserved, and generally limit abuse of this mechanism, additional language has been added from the current ordinance limiting exterior alterations (sec. 3.5.2.B).

• Courtyard Cluster (sec. 3.5.3)

Courtyard Cluster development is a building form that promotes community interaction through compact living clustered around a semi-private shared open space. The smaller than typical residential unit size is meant to provide a non-subsidized form of housing that is generally less expensive. Courtyard Clusters can also provide greater flexibility for families as their needs change over time and alternatives for seniors looking to downsize and remain in Newton. Given the intent of this development type, the Planning Department recommends limiting Courtyard Cluster developments to the R4 and N districts, which are proposed to be adjacent to amenities and resources found in village centers and public transit hubs.

Additional recommended changes

All changes, including the ones mentioned above, can be found within Attachment A provided with this memo. In addition, all the changes to Article 3 made between the draft shared in March 2020 and the latest draft shared here are documented in a changelog (Attachment B). Finally, a draft User's Guide to Article 3 – Residence Districts is provided here (Attachment C). The User's Guide is meant to outline how a property owner would go about using Article 3 to determine what they can and cannot do on their property, and call out the specific sections within Article 3 where more information can be found. Having the User's Guide is also meant to graphically visualize what is possible within each given Residence District. The next iteration of Article 3 will contain detailed graphics and tables that do this directly within the zoning document.

Meeting Objectives and Outcomes

The Planning Department hopes to use the August 13 ZAP meeting to illustrate how the proposed recommendation to Article 3 – Residence Districts better, and more closely, reflect the goals and objectives set forward by the Committee and City Council. To date, the Planning Department has focused on setting the correct mechanisms and standards, the actual zoning language, which will be presented at this meeting. The Planning Department hopes the Committee can come to a consensus on the following general items:

- That the proposed districts, and allowed building types within each district, facilitate future development that aligns with stated goals and objectives. This can be summarized as:
 - Larger lots with less building types, are appropriate for areas further away from village centers and public transit (Districts: R1, R2, and R3)
 - Smaller lots with more building types, are appropriate for areas closer to village centers and public transit (Districts: R4 and N)
- Allowing the option of two-units within the House A, House B, and House D building types ensures that the opportunity for more diverse housing is equitably distributed citywide and appropriately respects existing neighborhood contexts

 Special Permit allowances or requirements have been revised to apply to the forms of development that constitute greater levels of review and are recommended to be removed in instances that simplify and streamline the permitting process (a general Zoning Redesign objective) or would limit the ability to achieve the stated goals and objectives (ex. allowing certain multi-unit conversion by-right)

Looking Ahead

Coming to a general consensus on the proposed Residence Districts mechanisms and standards, and that they generally achieve the Committee/Council goals and objectives, will set up the Committee to discuss the Residence Districts map at the following meeting, on August 31. The Planning Department plans on presenting two data-based map frameworks that build from the 2018 draft zoning map, while more directly responding to the latest goals and objects affirmed in Committee.

Attachments

- Attachment A Article 3 Residence Districts, revised draft
- Attachment B Article 3 Residence Districts, change log
- Attachment C User's Guide to Residence Zoning in Newton, draft

#88-20

Page 8 of 10



Figure 1: Newton's Residential Districts and Existing Patterns

Figure 2: Maximum Width Requirements for Townhouse Sections and Small-Multi-Use Buildings

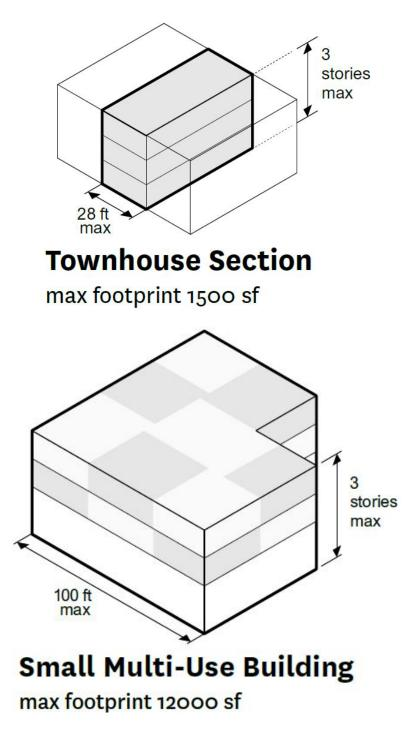




Figure 3: Two-family Development that Respect and Do Not Respect Neighborhood Character

Two-family home in Newton Highlands (closely matches House Type B)



Recently built two-family home in Newton Corner (does not match any House Type)

Article 3 Residence Districts

3.1. Residence Districts

The provisions of Article 3 apply to all real property within the Residence Districts as shown on the Newton Zoning Map.

3.1.1. Development Review.

Development on any lot, by right or by discretionary permit, requires the submittal of development review materials to the specified development review body as required in Article 11.

- A. A pre-submittal discussion or meeting with the Planning Department and/or Inspectional Services Department is recommended for all development (See Sec. 11.2.2).
- B. Proposed development may or may not necessitate Site Plan Approval, a Special Permit or a Variance based on the nature of the proposal. In such cases, additional development review is required in accordance with Article 11.
- C. Upon completion of the required development review or verification that no additional development review is necessary, the Commissioner of ISD shall issue a Zoning Consistency Determination indicating compliance with the provisions and procedures of this Ordinance. issuance of a building permit by ISD indicates compliance with the provisions and procedures of this ordinance.
- D. The Special Permit Granting Authority is determined by the thresholds listed in the table below, or by the uses on the lot (See Article 9).

-[Reserved]

Commented [ZL1]: Revised zoning map recommendations the Residential Districts will be shared prior to August 31, 2020 ZAP Meeting

Commented [ZL2]: The Planning Department recommends that the discussion on who is the Special Permit Granting Authority, and at what scale of project, to happen when taking up Article 11 – Administration.

3.1.2. Residence 1 District (R1)

A. Context Description.

The Residence 1 District is composed of neighborhoods characterized typically by larger homes on larger parcels of land. These neighborhoods consist almost entirely of single-unit residences with significant areas of landscaping and trees. Where other uses exist or may be proposed, the City would like to preserve the existing building stock by allowing for existing buildings to be renovated or converted to multiple dwelling units or to a civic institution.

B. Purpose.

- 1. To permit the development of detached residential buildings on individual lots in scale and context with these neighborhoods throughout the City.
- 2. To permit contextual modifications of existing detached residential buildings in a predictable manner for homeowners and neighbors.
- To create a mechanism for the preservation and continued use of <u>existing building</u> <u>stock architecturally significant homes</u> by allowing for existing buildings to be <u>renovated or</u> converted to multiple dwelling units or to a civic institution.
- 4. To promote, through building and lot design, community connections.

C. Dimensional Standards.

The following table contains lot standards for the Residence 1 District:

Lot Characteristics	S
Frontage:	Min. 80 ft, Max
Lot Depth:	N/A
Lot Coverage:	25% Max; +10% by SP (See Sec. 2.3.2)

The following table contains setback standards for the Residence 1 District:

Setbacks	Min	Max
Front:	25 ft	-
Side:	20 ft	-
Rear:	40 ft	-
Frontage Buildout	-	-

D. Building Types.

- 1. The following principal building types are permitted in the Residence 1 District:
 - a. House A (Sec. 3.2.3)
 - b. House B (Sec. 3.2.4)
 - c. House C (Sec. 3.2.5)
 - d. House D (Sec. 3.2.6)
 - e. Civic Building (Sec. 3.2.14)

E. Alternate Lot/Building Configurations.

1. The following alternate lot/building configurations are permitted <u>by Special Permit</u> in the Residence 1 District:

a.__Rear Lots (Sec. 3.5.1)

2. <u>Multi-Unit Conversions (Sec. 3.5.2) are permitted in the Residence 1 District.</u> Depending on the scale of the project, a Special Permit may be required.

Version 3: 08/07/2020

f. Multi-Unit Conversion (Sec. 3.5.2)

g. Courtyard Clusters (Sec. 3.5.3)

F. Allowed Uses.

Uses permitted in the Residence 1 District are described in Sec. 3.6 and subject to further regulations as described in each building type.

Article 3 - Page 3

3.1.3. Residence 2 District (R2)

A. Context Description.

The Residence 2 District contains quintessentially suburban neighborhoods with ample lawns and mostly single-unit residences, developed primarily in the 20th Century in areas between Newton's villages. Many of these neighborhoods are remote from the walkable village centers of the City and therefore do not have nearby gathering places, shops, or services.

B. Purpose.

- 1. To permit the development of detached residential buildings on individual lots in scale and context with these neighborhoods throughout the City.
- 2. To permit contextual modifications of existing detached residential buildings in a predictable manner for homeowners and neighbors.
- To create a mechanism for the preservation and continued use of <u>existing building</u> <u>stockarchitecturally significant homes</u> by allowing for existing buildings to be <u>renovated or</u> converted to multiple dwelling units or to a civic institution.
- 4. In limited circumstances, to retain or allow neighborhood serving commercial uses in order to enhance walkability and sustainability.
- 5. To promote, through building and lot design, community connections.

C. Dimensional Standards.

The following table contains lot standards for the Residence 2 District:

Lot Characteristics	
Frontage:	60 ft Min, 110 ft Max
Lot Depth:	-
Lot Coverage:	30% Max; +10% by SP (See Sec. 2.3.2)

The following table contains setback standards for the Residence 2 District:

Setbacks	Min	Max
Front:	Contextual Front Setback (See Sec. 3.4.1A)	40 ft
	Absolute Min: 20 ft	
Side:	12.5 ft	-
Rear:	30 ft	-
Frontage Buildout	Minimum greater of 12 ft or 25% of the lot frontage, whichever is greater; non-conforming lots exceeding the max. frontage have a min. of 27.5 ft	-

D. Building Types.

- 1. The following principal building types are permitted in the Residence 2 District:
 - a. House B (Sec. 3.2.4)
 - b. House C (Sec. 3.2.5)
 - c. Civic Building (Sec. 3.2.14)
- 2. The following principal building types are permitted, subject to a Special Permit, in the Residence 2 District:
 - a. House D (3.2.6)

Version 3: 08/07/2020

- b. Review Criteria. In its discretion to approve or deny a special permit authorizing <u>construction of a new</u> House D, the Special Permit Granting Authority must find that the application meets the following criteria:
 - i. The criteria for all Special Permits specified in Sec. 11.4.3.
 - ii. Design and landscaping is compatible with the neighborhood and adjacent properties.
 - iii. The site and building as designed, constructed, and operated will contribute significantly to the efficient use and conservation of natural resources and energy.

E. Alternate Lot/Building Configurations.

- 1. The following alternate lot/building configurations are permitted <u>by Special Permit</u> in the Residence 2 District:
 - a. Rear Lots (Sec. 3.5.1)
- 2. Multi-Unit Conversions (Sec. 3.5.2) are permitted in the Residence 2 District. Depending on the scale the project, a Special Permit may be required.
 - b: Courtyard Clusters (Sec. 3.5.3)

F. Allowed Uses.

Uses permitted in the Residence 2 District are described in Sec. 3.6 and subject to further regulations as described in each building type.

3.1.4. Residence 3 District (R3)

A. Context Description.

The Residence 3 District includes neighborhoods composed of single, two, and threeunit homes, frequently within walking distance to transit and activity centers. The intent of this district is to increase predictability for homeowners in how they may modify their homes and integrate appropriately scaled new homes into the fabric of the neighborhoods that make up this district.

- B. Purpose.
 - 1. To permit the development of detached residential buildings on individual lots in scale and context with these neighborhoods throughout the City.
 - 2. To permit contextual modifications of existing detached residential buildings in a predictable manner for homeowners and neighbors.
 - To create a mechanism for the preservation and continued use of <u>existing building</u> <u>stockarchitecturally significant homes</u> by allowing for existing buildings to be <u>renovated or</u> converted to multiple dwelling units or to a civic institution.
 - 4. In limited circumstances, to retain or allow neighborhood serving commercial uses in order to enhance walkability and sustainability.
 - 5. To promote, through building and lot design, community connections.

C. Dimensional Standards.

The following table contains lot standards for the Residence 3 District:

Lot Characteristics	
Frontage:	50 ft Min, 100 ft Max
Lot Depth:	-
Lot Coverage:	50% Max; +10% by SP (See Sec. 2.3.2)

The following table contains setback standards for the Residence 3 District:

Setbacks	Min	Max			
Front:	Contextual Front Setback (See Sec. 3.4.1A) Absolute Min: 10 ft	35 ft			
Side:	10 ft	-			
Rear:	20 ft	-			
Frontage Buildout	Minimumgreater of 12 ft or 25% of the lot frontage, whichever is greater; non-conforming lots exceeding the max. frontage have a min. of 25 ft				

D. Building Types.

- 1. The following principal building types are permitted in the Residence 3 District:
 - a. House B (Sec. 3.2.4)
 - b. House C (Sec. 3.2.5)
 - c. <u>DuplexTwo-Unit Residence</u> (Sec. 3.2.7)
 - d. Civic Building (Sec. 3.2.14)
- 2. The following principal building types are permitted, subject to a Special Permit, in the Residence 3 District:

Version 3: 08/07/2020

- a. <u>Triple Decker</u>3-Unit Building (Sec. 3.2.8)
- b. Review Criteria. In its discretion to approve or deny a special permit authorizing <u>construction of a new Triple-Decker</u>3-Unit Building, the Special Permit Granting Authority must find that the application meets the following criteria:
 - i. The criteria for all Special Permits specified in Sec. 11.4.3.
 - ii. Design and management strategies achieve compatibility with the neighborhood and adjacent residential properties.
 - iii. Off-street parking available provides an adequate supply of parking (drawing guidance from existing standards in the Newton Zoning Ordinance) while also minimizing the presence of large parking areas and extensive areas of pavement.
- E. Alternate Lot/Building Configurations.
 - 1. The following alternate lot/building configurations are permitted <u>by Special Permit</u> in the Residence 3 District:

a. Rear Lots (Sec. 3.5.1)

2. Multi-Unit Conversions (Sec. 3.5.2) are permitted in the Residence 3 District. Depending on the scale of the project, a Special Permit may be required.

b. Courtyard Clusters (Sec. 3.5.3)

F. Allowed Uses.

Uses permitted in the Residence 3 District are described in Sec. 3.6 and subject to further regulations as described in each building type.

3.1.5. Residence 4 District (R4)

A. Context Description.

The Residence 4 District includes neighborhoods composed mostly of multi-unit buildings, with single-unit residences as well, frequently within walking distance to transit and activity centers.

B. Purpose.

- To allow for multiple forms of development that create greater housing choices and opportunities that provides a transition between Residence 1, 2, and 3 Districts and the Neighborhood General Districts and Village Districts.
- 2. To permit contextual modifications of existing detached residential buildings in a predictable manner for homeowners and neighbors.
- To create a mechanism for the preservation and continued use of <u>existing building</u> <u>stock architecturally significant homes</u> by allowing for existing buildings to be <u>renovated or</u> converted to multiple dwelling units or to a civic institution.
- 4. In limited circumstances, to retain or allow neighborhood serving commercial uses in order to enhance walkability and sustainability.
- 5. To promote, through building and lot design, community connections.

C. Dimensional Standards.

The following table contains lot standards for the Residence 4 District:

Lot Characteristics	
Frontage:	<u>50</u> 40ft Min, 100 ft Max
Lot Depth:	-
Lot Coverage:	60% Max; +10% by SP (See Sec. 2.3.2)

The following table contains setback standards for the Residence 4 District:

Setbacks	Min	Max	
Front:	Contextual Front Setback (See Sec. 3.4.1A) Absolute Min: 5 ft	35 ft -	
Side:	<u>107.5</u> ft	-	
Rear:	<u>2015</u> ft	-	
	Minimumgreater of 12 ft or 25% of the lot		
Frontage Buildout	frontage <u>, whichever is greater;</u>		
Tioniage Dundout	non-conforming lots exceeding the max.		
	frontage have a min. of 25 ft		

D. Building Types.

- 1. The following principal building types are permitted in the Residence 4 District:
 - a. House B (Sec. 3.2.4)
 - b. House C (Sec. 3.2.5)
 - c. DuplexTwo-Unit Residence (Sec. 3.2.7)
 - d. Triple Decker3-Unit Building (Sec. 3.2.8)
 - e. Civic Building (Sec. 3.2.14)
- 2. The following principal building types are permitted, subject to a Special Permit, in the Residence 4 District:

Article 3 - Page 8

Attachment A

Version 3: 08/07/2020

- a. 4-8 Unit BuildingSmall Apartment House (Sec. 3.2.10)
- b. Review Criteria. In its discretion to approve or deny a special permit authorizing a new <u>Small Apartment House</u>4-8 Unit Building, the Special Permit Granting Authority must find that the application meets the following criteria:
 - i. The criteria for all Special Permits specified in Sec. 11.4.3.
 - ii. Design and management strategies achieve compatibility with the neighborhood and adjacent residential properties.
 - iii. Off-street parking available provides an adequate supply of parking (drawing guidance from existing standards in the Newton Zoning Ordinance) while also minimizing the presence of large parking areas and extensive areas of pavement.
 - iv.jii. Preservation and/or enhancement of landscaped areas and trees, especially to serve as a buffer to neighboring lots.

E. Alternate Lot/Building Configurations.

- 1. The following alternate lot/building configurations are permitted <u>by Special Permit</u> in the Residence 4 District:
 - a.__Rear Lots (Sec. 3.5.1)
 - b. Courtyard Clusters (Sec. 3.5.3)
- 2. Multi-Unit Conversions (Sec. 3.5.2) and Multi-Building Assemblages (Sec. 3.5.4) are permitted in the Residence 4 District. Depending on the scale of the project, a Special Permit may be required.
- 3. Multi-Unit Conversion (Sec. 3.5.2)
 - c. Courtyard Clusters (Sec. 3.5.3)
- 4. Multi-Building Assemblage (Sec. 3.5.4)

F. Allowed Uses.

Uses permitted in the Residence 4 District are described in Sec. 3.6 and subject to further regulations as described in each building type.

3.1.6. Neighborhood General District (N)

A. Context Description.

Within a short walk of the amenities, mixture of uses, and transit options found in Newton's village centers, the Neighborhood General District serves as a transition from the village centers to the adjoining neighborhoods. With easy access to the above amenities, these areas are appropriate for a wider range of housing types, including small multi-unit residential buildings and townhouses, as well as a range of small-scale neighborhood-serving commercial spaces.

B. Purpose.

- To allow for multiple forms of development that create greater housing choices and opportunities that balance the scale of the adjacent residential neighborhoods and village centers.
- 2. To permit the development of detached residential buildings on individual lots.
- 3. To permit townhome-style buildings.
- 4. To permit contextual modifications of existing detached residential buildings in a predictable manner for homeowners and neighbors.
- 5. To retain or allow neighborhood serving commercial uses in order to enhance walkability and sustainability.
- To create a mechanism for the preservation and continued use of <u>existing building</u> <u>stockarchitecturally significant homes</u> by allowing for existing buildings to be <u>renovated or</u> converted to multiple dwelling units or to a civic institution.
- 7. To promote, through building and lot design, community connections.

C. Dimensional Standards.

The following table contains lot standards for the Neighborhood General District:

Lot Characteristics	
Frontage:	<u>40</u> 30 ft Min, 100 ft Max
Lot Depth:	-
Lot Coverage:	70% Max; +10% by SP (See Sec. 2.3.2)

The following table contains setback standards for the Neighborhood General District:

Setbacks	Min	Max
Front:	Contextual Front Setback (See Sec. 3.4.1A)	25
FIOIIL.	Absolute Min: 0 ft	ft
Side:	7.5 ft	-
Rear:	15 ft	-
	Minimumgreater of 12 ft or 40% of the lot	
Frontage Buildout	frontage, whichever is greater;	
Frontage Bulloout	nonconforming lots exceeding the max.	
	frontage have a min. of 40 ft	

D. Building Types.

- 1. The following principal building types are permitted in the Neighborhood General District:
 - a. House B (Sec. 3.2.4)

Version 3: 08/07/2020

- b. House C (Sec. 3.2.5)
- c. DuplexTwo-unit residence (Sec. 3.2.7)
- d. Triple Decker3-Unit Building (Sec. 3.2.8)
- e. Townhouse Section (Sec. 3.2.9)
- f. Small Apartment House4-8 Unit Building (Sec. 3.2.10)
- g. Shop House (Sec. 3.2.11)
- h. Small Shop (Sec. 3.2.13)
- i. Civic Building (Sec. 3.2.14)
- 2. The following principal building types are permitted, subject to a Special Permit, in the Neighborhood General District:
 - a. Small Multi-Use Building (Sec. 3.2.12)

E. Alternate Lot/Building Configurations.

- 1. The following alternate lot/building configurations are permitted by Special Permit in the Neighborhood General District:
 - a. Rear Lots (Sec. 3.5.1)
 - b: Multi-Unit Conversion (Sec. 3.5.2)
 - e.b. Courtyard Clusters (Sec. 3.5.3)
- A-Multi-Unit Conversions (Sec. 3.5.2) and Multi-Building Assemblages (Sec. 3.5.4) areis permitted in the Neighborhood General District. Depending on the scale of the project, a Special Permit may be required.
- F. Review Criteria. In its discretion to approve or deny a special permit authorizing a new small multi-use building or a multi-building assemblage, the Special Permit Granting Authority must find that the application meets the following criteria:
 - 1. The criteria for all Special Permits specified in Sec. 11.4.3.
 - 2. Design and management strategies achieve compatibility with the neighborhood and adjacent residential properties.
 - 3. Transportation management and design strategies intend to reduce reliance on single-occupant automobiles.
 - 4. On and off-street parking available provides an adequate supply of parking (drawing guidance from existing standards in the Newton Zoning Ordinance) while also minimizing the presence of large parking areas and extensive areas of pavement.
 - 5.4. Preservation and/or enhancement of landscaped areas and trees, especially to serve as a buffer to neighboring lots.

G. Allowed Uses.

Uses permitted in buildings in the Neighborhood General District are described in Sec. 3.6 and subject to further regulations as described in each building type.

3.2. Building Types.

3.2.1. Introduction to Building Types.

This Ordinance uses building types as a tool to regulate development within each zoning district.

- A. Building types are a way of organizing standards for the size, shape, and scale of principal buildings. Standards should be read in conjunction with Article 2, which includes rules of measurement.
- B. Building type standards apply to all principal buildings, whether new construction, renovation or addition to an existing structure, and redevelopment.
- C. In contrast to applying generic dimensional standards to all principal structures, the use of Building Types as a regulatory tool allows dimensional standards to differ from one class or kind of structure to another within the same district.
- D. The selection of building types permitted within a zoning district combine with the mix of permitted uses to define the intended character of each zoning district.

3.2.2.- Special Permit to Vary the Dimensional Standards of a Building Type.

A Special Permit may be granted to vary the dimensions of a building type within the standards specified and in accordance with Sec. 11.4.

- A.—Review Criteria. In its discretion to approve or deny a special permit authorizing a variation in the dimensional standards of a building type, the Special Permit Granting Authority must find that the application meets the following criteria:
 - 1.—The criteria for all Special Permits specified in Sec. 11.4.3.
 - 2. Design strategies achieve compatibility with the scale of neighboring properties.
 - 3.—Design strategies break up the massing and modulate the roof line.

3.2.2. Building Assembly

- A. Building Types are comprised of the Main Massing of a building and various additional Building Components.
- B. The Main Massing is the primary and the most important portion defining a Building Type's form and scale. The Main Massing of each Building Type is regulated using building dimensional standards that differ for each type.
- C. Building Components are accessory features attached to the main massing of a Principal Building, or other Building Components to create assemblies of coomponents. Building Components increase the habitable square footage or enhance the usefulness of a building. Each Building Component has dimensional standards that differ for each type.
- A.D. Building Components provide an important means for achieving variety and individuality in design and are permitted as indicated for each Building Type.

Version 3: 08/07/2020

3.2.3. House A

A. Description.

A house with a large footprint and up to 2.5 stories. House A building types are common in several Newton neighborhoods like Chestnut Hill, Waban, and West Newton Hill. House A types may have been built in several eras of Newton's development history from the era when Newton was a destination for country estates to the modern development period of the 1980s to the present.

B. Building Dimensional Standards.

Building Width		Building Depth	Building Footprint	Number of Stories	Story Heights
Min	Max	Max	Max	Max	All Stories
25 ft	100 ft	100 ft	2,400 sf	2.5 stories	Max 12 ft SP: 14 ft

SP = Special Permit with mandatory design review (See Sec. 3.2.2)

C. Fenestration on the Front Elevation.

- 1. Ground Story Fenestration: 20% Minimum, 70% Maximum
- 2. Upper Story Fenestration: 10% Minimum, 70% Maximum

D. Roof Types.

All Roof Types are permitted.

- E. Additional Standards.
 - 1. Only residential use categories are permitted; option for use conversion of an existing building according to Sec. 3.6.1.B.
 - Maximum of (1 or 2) Residential Unit; option for Multi-unit conversion according to Sec. 3.5.2.
 - 3. The following Building Components may be used to increase the maximum Building Footprint by no more than 25 percent:

a. Side Wing (Sec. 3.3.2.F) d.b. Rear Addition (Sec. 3.3.2.G) **Commented [ZL3]:** Allowing two-units within these residential House Types can help achieve the City Council goals of increasing housing opportunity (citywide) in a form that matches and responds the existing residential building forms within Newton's neighborhoods.

3.2.4. House B

A. Description.

A house with a medium footprint and up to 2.5 stories. House B building types can be found throughout Newton. The House B type includes typical midscale Victorian homes close to village centers, and midscale Colonial homes frequently built in the era of suburban infill between Newton's historic village centers.

B. Building Dimensional Standards.

Building Width		Building Depth	Building Footprint	Number of Stories	Story Heights
Min	Max	Max	Max	Max	All Stories
15 ft	65 ft	90 ft	1,400 sf	2.5 stories	Max 12 ft SP: 14 ft
SP = Special Permit with mandatory Design Review (See Sec. 3.2.2)					

C. Fenestration on the Front Elevation.

- 1. Ground Story Fenestration: 20% Minimum, 70% Maximum
- 2. Upper Story Fenestration: 10% Minimum, 70% Maximum

D. Roof Types.

All Roof Types are permitted.

- E. Additional Standards.
 - 1. Only residential use categories are permitted; option for use conversion of an existing building according to Sec. 3.6.1.B.
 - Maximum of (1 or 2) Residential Unit; option for Multi-unit conversion according to sec. 3.5.2.
 - 3. The following Building Components may be used to increase the maximum Building Footprint by no more than 25 percent:
 - a. Side Wing (Sec. 3.3.2.F) e.b. Rear Addition (Sec. 3.3.2.G)

Commented [ZL4]: Allowing two-units within these residential House Types can help achieve the City Council goals of increasing housing opportunity (citywide) in a form that matches and responds the existing residential building forms within Newton's neighborhoods.

3.2.5. House C

A. Description.

A house with a small footprint and up to 1.5 stories. House C building types are located across Newton and are most typified by the bungalow or cape house style. House C building types are most likely to have been built between the 1920s when the bungalow style gained popularity through the post-war construction boom of the 1950s.

B. Building Dimensional Standards.

Building Width		Building Depth	Building Footprint	Number of Stories	Story Heights	
	Min	Max	Max	Max	Max	All Stories
	12 ft	65 ft	80 ft	1,200 sf	1.5 stories	Max 12 ft SP: 14 ft

SP = Special Permit with mandatory Design Review (See Sec. 3.2.2)

C. Fenestration on the Front Elevation.

1. Ground Story Fenestration: 20% Minimum, 70% Maximum

D. Roof Types.

All Roof Types with an equivalent of 0 or 0.5 stories are permitted.

E. Additional Standards.

- 1. Only residential use categories are permitted; option for use conversion of an existing building according to Sec. 3.6.1.B.
- Maximum of 1 Residential Unit; option for Multi-unit conversion according to sec. 3.5.2.
- 3. The following Building Components may be used to increase the maximum Building Footprint by no more than 25 percent:

a. Side Wing (Sec. 3.3.2.F) f.b. Rear Addition (Sec. 3.3.2.G)

3.2.6. House D

A. Description.

A house with a large footprint and no more than 1 story. House D building types are best known as Ranch houses – and are characterized by 1-floor living with or without a basement. The House D building type is most common in southern Newton and is typical of mid-20th century development.

B. Building Dimensional Standards.

Buildinę	g Width	Building Depth	Building Footprint	Number of Stories	Story Heights
Min Max Max		Max	Max	Max	Ground Story
30 ft	120 ft	100 ft	<u>2,300</u> 3,500 sf	1 story	Max 12 ft SP: 14 ft

SP = Special Permit with mandatory Design Review (See Sec. 3.2.2)

C. Fenestration on the Front Elevation.

1. Ground Story Fenestration: 20% Minimum, 70% Maximum

D. Roof Types.

All Roof Types with an equivalent of 0 stories are permitted.

E. Additional Standards.

- 1. Only residential use categories are permitted; option for use conversion of an existing building according to Sec. 3.6.1.B.
- Maximum of (1 or 2) Residential Unit; option for Multi-unit conversion according to sec. 3.5.2.
- 3. The following Building Components may be used to increase the maximum Building Footprint by no more than 25 percent:

a. Side Wing (Sec. 3.3.2.F) g.b. Rear Addition (Sec. 3.3.2.G) **Commented [ZL5]:** Allowing two-units within these residential House Types can help achieve the City Council goals of increasing housing opportunity (citywide) in a form that matches and responds the existing residential building forms within Newton's neighborhoods.

3.2.7. Duplex Two-Unit Residence

A. Description.

The two-unit residenceDuplex building type is common in Newton's traditional mill village areas like the Upper Falls and Nonantum, as well as in early commuter neighborhoods near transit like West Newton, Newtonville and Auburndale. Two-unit residenceDuplex building types arecan be organized with one unit above and one below, two units side-by-side, or the second floor is split between the two units a combination as in the case of a "Philadelphia-style" duplex.

B. Building Dimensional Standards.

Building	ding Width Building Depth		Building Footprint	Number of Stories	Story Heights
Min	Min Max Max		Max	Max	All Stories
20 ft	65 ft	80 ft	<u>1,8002,000 sf</u>	2.5 stories	Max 12 ft SP: 14 ft

SP = Special Permit with mandatory Design Review (See Sec. 3.2.2)

C. Fenestration on the Front Elevation.

- 1. Ground Story Fenestration: 20% Minimum, 70% Maximum
- 2. Upper Story Fenestration 10% Minimum, 70% Maximum

D. Roof Types.

All roof types are permitted.

- E. Additional Standards.
 - 1. Only residential use categories are permitted; option for use conversion of an existing building according to Sec. 3.6.1.B.
 - Must have 2 Residential Units, one on the first floor and one on the second floor. Alternatively, may have 2 Residential Units with the first unit comprised of the first floor and a portion of the second floor, and the second unit comprised of the remainder of the second floor.
 - 3. The following Building Components may be used to increase the maximum Building Footprint by no more than 25 percent:

a. Side Wing (Sec. 3.3.2.F) h.b. Rear Addition (Sec. 3.3.2.G)

3.2.8. Triple Decker 3-Unit Building

A. Description.

A small multi-unit residential building containing 3 units, <u>vertically stackedne more, no less</u>. The scale of a <u>Triple Decker</u>3-Unit Building is similar to 1- and 2-unit building types nearby, just with a few smaller than average units. <u>Triple Decker building typesApartment houses</u> were commonly built during the industrial revolution, and include the triple-decker, a building type unique to New England communities.

B. Building Dimensional Standards.

Building	Building Width		Building Footprint	Number of Stories	Story Heights
Min	Min Max Max		Max	Max	All Stories
20 ft	65 ft	80 ft	<u>1,800</u> 1,600 sf	3 stories	Max 12 ft SP: 14 ft

SP = Special Permit with mandatory Design Review (See Sec. 3.2.2)

C. Fenestration on the Front Elevation.

- 1. Ground Story Fenestration: 20% Minimum, 70% Maximum
- 2. Upper Story Fenestration: 10% Minimum, 70% Maximum

D. Roof Types.

All Roof Types are permitted.

- E. Additional Standards.
 - 1. Only residential use categories are permitted; option for use conversion of an existing building according to Sec. 3.6.1.B.
 - Must have 3 residential units, stacked one over the other.
 - 3. The following Building Components may be used to increase the maximum Building Footprint by no more than 10 percent:
 - a. Side Wing (Sec. 3.3.2.F)
 - i.b. Rear Addition (Sec. 3.3.2.G)

3.2.9. Townhouse Section

A. Description.

A series of connected one- to two-unit houses, called townhouse sections, with separate entrances. The townhouse section building type first are seen in Newton in the late -18th century, but most townhouses in Newton date from the late 20th and early 21st century. Traditional townhouses come up to the street with alley access from the rear. Assemblages of 3 or 4 townhouse sections are found in neighborhoods across Newton. Large townhouse complexes are more typically found in southern Newton.

B. Building Dimensional Standards.

The following standards apply to each townhouse section.

Building	g Width	Building Depth	Building Footprint	Number of Stories	Story Heights
Min	Max	Max	Max	Max	All Stories
14 ft	28 ft	_	1,500 sf	3 stories	Max 12 ft
1411	2011	_		3 5101165	SP: 14 ft

SP = Special Permit with mandatory Design Review (See Sec. 3.2.2)

C. Fenestration on the Front Elevation.

The following standards apply to each townhouse section:

- 1. Ground Story Fenestration: 20% Minimum, 70% Maximum
- 2. Upper Story Fenestration: 10% Minimum, 70% Maximum

D. Roof Types.

All Roof Types are permitted.

E. Additional Standards.

- 1. Only residential use categories are permitted; option for use conversion of an existing building according to Sec. 3.6.1.B.
- 2. Maximum of 2 Residential Units are permitted per townhouse section.
- In no case may an attached series of townhouses contain less than 2 townhouse sections or more than 8 townhouse sections.
- At least <u>24</u> <u>T</u>townhouse <u>Section</u><u>unit</u> in a series must be oriented toward the primary front lot line.
- 5. The following Building Components may be used to increase the maximum Building Footprint by no more than 10 percent:

a. Side Wing (Sec. 3.3.2.F)

j.b. Rear Addition (Sec. 3.3.2.G)

3.2.10.4-8 Unit BuildingSmall Apartment House

A. Description.

A <u>Small Apartment House is</u> small multi-unit residential building. Whether built as a standalone building or as part of a complex, small apartment buildings typically are no taller than the peak of the roof of houses and apartment houses in the surrounding neighborhood and <u>approximatelyabout</u> the footprint of two <u>mid-large attached houseDuplex or Triple-Decker</u> building types.

B. Building Dimensional Standards.

Buildinę	g Width	Building Depth	Building Footprint	Number of Stories	Story Heights				
Min	Min Max		Max	Max	All Stories				
20 ft 75 ft		80 ft	<u>3,600</u> 2,500 sf	3 stories	Max 12 ft SP: 14 ft				
SP = Spec	CD - Changial Dermit with mandatory Design Deview (Cap Cap 2.2.2.)								

C. Fenestration on the Front Elevation.

- 1. Ground Story Fenestration: 20% Minimum, 70% Maximum
- 2. Upper Story Fenestration: 10% Minimum, 70% Maximum

D. Roof Types.

- All Roof Types are permitted.
- E. Additional Standards.
 - 1. Only residential use categories are permitted; option for use conversion of an existing building according to Sec. 3.6.1.B.
 - 2. Must have between 4 and 8 residential units.
 - 3. Outdoor Amenity Space (Sec. 2.9): 1/dwelling unit, may be shared.
 - 4. The following Building Components may be used to increase the maximum Building Footprint by no more than 10 percent:

a. Side Wing (Sec. 3.3.2.F)

k.b. Rear Addition (Sec. 3.3.2.G)

3.2.11. Shop House

A. Description.

A small mixed-use building, typically a house with a ground floor shopfront containing a commercial use. Shop houses typically start as house or townhouse section building types with a shopfront added to the front elevation. Shop houses are commonly found at the edges of Newton's traditional village centers and can contain a variety of uses. <u>Often shop houses are grouped together as multi-building assemblages.</u>

B. Building Dimensional Standards.

Building Width		Building Depth	Building Footprint	Number of Stories	Story H	leights
Min	Max	Max	Max	Max	Ground Story	Upper Stories
20 ft	40 ft	80 ft	2,000 sf	2.5 stories	Max 20 ft	Max 12 ft SP: 14 ft

SP = Special Permit with mandatory Design Review (See Sec. 3.2.2)

C. Fenestration on the Front Elevation.

- 1. Ground Story Fenestration: 40% Minimum
- 2. Upper Story Fenestration: 10% Minimum, 70% Maximum
- 3. Max Blank Wall = 20 ft x 20 ft

D. Roof Types.

All Roof Types are permitted.

E. Additional Standards.

- 1. Loading and Garage Bays. Loading and Garage doors are considered blank walls.
- 2. Ground floor Standards:
 - a. A minimum of 30% of the ground floor, that portion of the structure closest to the street, must be utilized for non-residential uses.
 - b. Ground floor non-residential uses must be located along the front elevation.
- 3. Upper stories must be a residential use or office use.
- 4. Residential Units Factor:
 - a. Base = 1,2001,250
 - b. 100% Affordable or Sustainable Design Standard = 900
- 5. Outdoor Amenity Space: 1/dwelling unit, may be shared.
- 6. The following Building Components may be used to increase the maximum Building Footprint by no more than 10 percent:

c. Side Wing (Sec. 3.3.2.F)

e.d. Rear Addition (Sec. 3.3.2.G)

3.2.12. Small Multi-Use Building

A. Description.

A small mixed-use building that has ground floor commercial activity along the frontage and either residential or commercial uses on the upper floors. Small multi-use building types are found in many village centers in Newton.

B. Building Dimensional Standards.

Building Width		Building Depth	Building Footprint	Number of Stories	Story	Heights
Min	Max	Max	Max	Max	Ground Story	Upper Stories
40 ft	100 ft	150 ft	12,000 sf	3 stories	Min 14 ft Max 24 ft SP: +/-2	

SP = Special Permit with mandatory Design Review (See Sec. 3.2.2)

C. Fenestration on the Front Elevation.

- 1. Ground Story Fenestration: <u>3050</u>% Minimum
- 2. Upper Story Fenestration: 20% Minimum, 70% Maximum
- 3. Max Blank Wall = 20 ft x 20 ft
- 4. Principal non-residential Entrance Spacing: min. 1 entrance in each 40 ft of front elevation

D. Roof Types.

All Roof Types are permitted.

- E. Additional Standards.
 - 1. Loading and Garage Bays. Loading and Garage doors are considered blank walls.
 - 2. Ground Story Non-residential Use Dimensional Standards:
 - a. A minimum of 50% of the ground story, that portion of the structure closest to the street, must be utilized for non-residential uses.
 - a.b. Ground story non-residential uses must be located along the front elevation.
 - b.c. Ground story non-residential use space must be a minimum depth of 50 ft or 60% of the building depth whichever is less.
 - e.d. The ground story non-residential use dimensional standards may be varied by Special Permit in accordance with Sec. 3.2.2.
 - 3. Residential Units Factor:
 - a. Base = 1,2001,250
 - b. 100% Affordable/Sustainable Design Standard = 900
 - 4.__Outdoor Amenity Space: 1/dwelling unit, may be shared.
 - 5. The following Building Components may be used to increase the maximum Building Footprint by no more than 10 percent:
 - a. Side Wing (Sec. 3.3.2.F)
 - b. Rear Addition (Sec. 3.3.2.G)

Version 3: 08/07/2020

3.2.13. Small Shop

A.-Description.

A single-story commercial building, typically for a retail or service use. Small shop building types generally contain one, but may contain a few, smaller commercial establishments with an active frontage.

B.-Building Dimensional Standards.

Buildin	g Width	Building Depth	Building Footprint	Number of Stories	Story Heights
Min	Max	Max	Max	Max	Ground Story
18 ft	-100 ft	100 ft	7,000 sf	1.5 stories	Min 12 ft Max 24 ft

C.-Fenestration on the Front Elevation.

1. Ground Story Fenestration: 60% Minimum

2. Max Blank Wall = 20 ft x 20 ft

3. Principal Entrance Spacing: min. 1 entrance in each 40 ft of front elevation

D.-Roof Types.

All Roof Types with an equivalent of 0 or 0.5 stories are permitted.

E. Additional Standards.

1. Loading and Garage Bays. Loading and Garage doors are considered blank walls.

2. No residential uses.

3.2.14. Civic Building

A.-Description.

A landmark community building with a limited range of community-oriented uses, such as a building constructed for a religious or educational institution, or as a community center.

B.-Building Dimensional Standards.

Building Width		Building Depth	Building Footprint	Number of Stories	Story Heights
Min Max		Max	Max	Max	All Stories
14 ft 300 ft		200 ft	30,000 sf	4.5 stories	Max 14 ft

C.-Fenestration on the Front Elevation.

1. Ground Story Fenestration: 20% Minimum, 70% Maximum

2. Upper Story Fenestration: 10% Minimum, 70% Maximum

D. Roof Types.

All Roof Types are permitted.

E. Additional Standards

- +. A Civic Building Type may only be occupied by Religious & Educational Uses Protected by M.G.L. 40A. Sec. 3 or Public Service Uses.
- 2. A Civic Building Type may be converted to commercial or residential uses by Special Permit as described in Sec. 3.6.2 and Sec. 3.6.1.B.

3.3. Building Components.

3.3.1. Introduction and General Standards.

Building Components are accessory features that attach to the building type and increase the habitable square footage or enhance the usefulness of a building. These components provide an important means for achieving variety and individuality in design of building facades and are permitted as indicated for each building type. Building Components are permitted as specified in the table below. Building Components that are not identified in the table below are prohibited. Unless otherwise specified, Building Components may attach to other Building Components to create assemblies of components.

	Bay	Balcony	Porch	Projected Entry	Corner Feature	Side Wing	Rear Addition	Dormer	Cross Gable	Roof Deck
House A	<u>P</u>	P	P	P	<u>P</u>	P	P	P	P	P
House B	<u>P</u>	P	<u>P</u>	<u>P</u>	<u>P</u>	<u>P</u>	P	<u>P</u>	<u>P</u>	P
House C	<u>P</u>	P	<u>P</u>	<u>P</u>	<u>P</u>	P	P	P	<u>P</u>	P
House D	P	P	<u>P</u>	<u>P</u>	<u>P</u>	P	P	P	<u>P</u>	P
Duplex	<u>P</u>	<u>P</u>	<u>P</u>	<u>P</u>	<u>P</u>	<u>P</u>	<u>P</u>	<u>P</u>	<u>P</u>	P
Triple Decker	P	P	P	P	<u>P</u>	<u>SP</u>	<u>SP</u>	P	P	P
Townhouse	P	P	<u>P</u>	<u>P</u>	<u>P</u>	<u>SP</u>	<u>SP</u>	P	<u>P</u>	P
Section										
<u>Small</u>	P	<u>P</u>	<u>P</u>	<u>P</u>	<u>P</u>	<u>SP</u>	<u>SP</u>	P	<u>P</u>	P
Apartment										
<u>House</u>										
Shop House	P	<u>P</u>	<u>P</u>	<u>P</u>	<u>P</u>	<u>SP</u>	<u>SP</u>	<u>P</u>	<u>P</u>	<u>P</u>
Small Multi-Unit	<u>P</u>	<u>P</u>	<u>P</u>	<u>P</u>	<u>P</u>	<u>SP</u>	<u>SP</u>	<u>P</u>	<u>P</u>	<u>P</u>
<u>Building</u>										
P - Permitted SP- Special Permit										

3.3.2. Architectural Components. on the Front Elevation.

Any architectural components must be fully compliant with the setbacks and lot coverage requirements unless otherwise specified within the standards of that individual architectural component.

A. Bay.

- 1. Description. A bay is a window assembly extending from the main body of a building to permit increased light, provide multi-direction views, and articulate a building wall. Two Bays can connect around corners to create distinctive living space or terminate in an important axis.
- 2. Dimensions.

Min Max

Version 3: 08/07/2020

Width (each bay)	-	Greater of 20% of wall length or 12 ft
Depth	-	3 ft
Fenestration	60%	-
Permitted Setback Encroachment		
Front	-	3 ft
Side & Rear	-	0 ft

3. Additional Standards.

- a. Bays may not cover more than 40% of the width of the front elevation on any story.
- b. In the Neighborhood General district, bays may project over the sidewalk of a public way under the following circumstances:
 - i. Bay must have a minimum of 20 ft clearance above the sidewalk.
 - ii. Permits for new bays over the public-way require written permission from the Commissioner of Public Works, verifying that the bay does not interfere with public infrastructure and maintenance needs.

B. Balcony.

1. Description. An unenclosed platform with a railing that provides outdoor amenity space on upper stories.

2. Dimensions.

	Min	Max
Width (each balcony)	5 ft	Greater of 20% of
width (each balcony)	510	wall length or 12 ft
Depth	3 ft	8 ft
Clearance	10 ft	-
Permitted Setback Encroachment		
Front	-	3 ft
Side & Rear	-	O ft

3. Additional Standards.

- a. Balconies may be recessed, projecting, or a combination of the two.
- b. The guard rail of any balcony oriented toward a front lot line must permit views of the public realm through the posts and rails with a maximum height of 48" for an opaque enclosure at the bottom of the guardrail.
- c. In the Neighborhood General district, balconies may project over the sidewalk of a public way under the following circumstances:
 - i. Balcony must have a minimum of 20 ft clearance above the sidewalk.
 - ii. Balcony may extend up to 3 ft over a sidewalk.
 - Permits for new balconies over the public-way require written permission from the Commissioner of Public Works, verifying that the balcony does not interfere with public infrastructure and maintenance needs.

C. Front Porch.

- 1. Description. An unenclosed platform connected to a principal building that provides outdoor amenity space forward of the front elevation.
- 2. Dimensions.

Version 3: 08/07/2020

	Min	Max
Width	8 ft	Same as Principal Building elevation width
Depth	6 ft	-
Permitted Setback Encroachment		
Front	-	6 ft
Side & Rear	-	O ft

3. Standards.

- Stairs or ramp may encroach upon the front setback by a maximum of 4 feet beyond the front porch but must be at least 2 feet from the front property line.
- b. The guard rail of any front porch oriented toward a front lot line must permit views of the public realm through the posts and rails with a maximum height of 48" for an opaque enclosure at the bottom of the guardrail.
- c. A front porch may be screened or open.
- d. Front porches may include multiple levels for buildings of 2 or more stories, provided the footprint is the same as at the ground floor or reduced on upper stories.

D. Projecting Front Entry.

- 1. Description. An enclosed or unenclosed entry to a principal building.
- 2. Dimensions.

	Min	Max
		8 ft or 20% of the Principal
Width	4 ft	Building elevation whichever
		greater
Ceiling Height	-	12 ft
Permitted Setback		
Encroachment		
Front	-	4 ft
Side & Rear	-	0 ft

3. Standards.

a. Uncovered stairs or ramp, at the minimal width required by building code, may encroach upon the front setback, but must be at least 2 feet from the front property line.

E. Turret.

+. Description. A small, decorative, tower-like extension from the wall or corner of a building, meant to provide distinctive living space or to terminate an important axis.

2. Dimensions.

	Min	Max
Width	6 ft	10 ft
Depth	6 ft	10 ft
Height	-	Stories equal to the principal building type
Fenestration	30%	-

Version 3: 08/07/2020

Permitted Setback Encroachments		
Front	-	2 ft
Side	-	2 ft
Rear	-	-

3. Standards.

- a. A building may include a maximum of one turret.
- b. The highest point of the roof of a turret may be higher than the highest point of the roof of the primary building by up to 10%.
- E. Turrets may wrap around corners.Side Wing
 - Description. A multi-story extension from one or more side walls of a building. A Side Wing constitutes a Building Component only if its addition to the Main Massing of a Principal Building would exceed the maximum Building Footprint for that Building Type. A Side Wing added to a Principal Building that does not exceed the maximum Building Footprint for that Building Type shall be part of the Main Massing of the building.
 - 2. Dimensions.

	Min	Max
Setback from Front Elevation	<u>8 ft</u>	<u> </u>
Width		50% of the Front
Width	=	Elevation width
Denth		100% of the Front
<u>Depth</u>	=	Elevation width
Height		Stories equal to the
Height	=	principal building type
Permitted Setback		
Encroachments		
<u>Front</u>	=	<u>0 ft</u>
Side & Rear	=	<u>0 ft</u>
Standarda		

- 3. Standards.
 - a. Side wings must include similarly style roof as the Principal Building.
 - b. Side wings may be centered or offset at the side wall of the Principal Building, provided they share at least 6 feet with the common wall.
 - c. A Side wing may be used for vehicular parking, provided it complies with Garage Design Standards (see Sec. 3.4.2).

F. Rear Addition

- 1. Description. A rear addition is an extension from the rear wall of a building. A Rear Addition constitutes a Building Component only if its addition to the Main Massing of a Principal Building would exceed the maximum Building Footprint for that Building Type. A Side Wing added to a Principal Building that does not exceed the maximum Building Footprint for that Building Type shall be part of the Main Massing of the building.
- 2. Dimensions.

	Min	Max
<u>Width</u>	=	<u>Max width of rear wall,</u> less 2 ft

Version 3: 08/07/2020

<u>Footprint</u>	=	50% of Principal Building Footprint
<u>Height</u>	=	Stories equal to the principal building type
Permitted Setback		
Encroachments		
<u>Front</u>	=	<u>0 ft</u>
Side & Rear	=	<u>0 ft</u>

3. Standards.

a. A rear addition may extend only backward from the rear of a building

b. Rear additions may be centered or offset at the rear wall of the Principal Building, provided they share at least 6 feet with the common wall.

- c. The slope of any pitched roof of a rear addition must be equal to or less than slope of the roof of the Principal Building
- d. A rear addition may be used for vehicular parking, provided it complies with Garage Design Standards (see Sec. 3.4.2).

3.3.3. Roof Components.

A. Dormer.

 Description. A Deformer is a windowed roof form that projects vertically from a sloped roof to provide light into and increase the habitable space of a half-story. A Dormer constitutes a Building Component only if its addition to the Main Massing of a Principal Building would exceed the maximum Number of Stories or Story Height for that Building Type. A dormer added to a Principal Building that does not exceed the maximum Number of Stories or Story Height for that Building Type shall be part of the Main Massing of the building.

2. Dimensions.

Width (max)	<u>Window(s)</u> width + 18 in
Side Wall Setback (min)	
Roof with eave	<u>0 ft</u>
Roof without eave	<u>1 ft</u>
Front and Rear Wall Setback	<u>3 ft</u>

- a: A dormer may be no wider than 50 percent of the length of the exterior wall of the story next below. Where more than one dormer is located on the same side of the roof, the width of all dormers combined may not exceed 50 percent of the length of the exterior wall next below.
 - i. A dormer on the rear wall of a House C may extend up to 75% of the length of the building wall below.
- b. The vertical plane of the side wall of any dormer shall not be closer than 3 feet from the vertical plane of the intersection of the roof and the main building end wall nearest the dormer.

2.3. Standards.

a. Dormers may be used with any roof with a minimum slope of 4:12 (18.43°).type, except the flat roof.

Version 3: 08/07/2020

- b.__No dormer may extend above the roof ridge line.
- c. A dormer may be no wider than 50 percent of the length of the exterior wall of the story next below. Where more than one dormer is located on the same side of the roof, the width of all dormers combined may not exceed 50 percent of the length of the exterior wall next below.
 - i. A dormer on the rear wall of a House C may extend up to 75% of the length of the building wall below.

B. Cross Gable.

- Description. A cross gable is a sloped roof that projects perpendicularly from the main roof of a building to increase the habitable space of a half story or add architectural distinction to a <u>half-story.low gabled roof.</u>
- 2. Dimensions.
 - a. A Cross Gable may not exceed 50% of the eave length of the roof to which it connects.
- 3. Standards.
 - a. A cross gable may only be used with <u>half-story roofs (Sec. 2.6.3.D).a</u> gable or low gable roof type.
 - The ridge and eave of the cross gable must be structureally integrated into the ridge and eave of the principal building roof.

C. Roof Deck.

- 1. Description. A raised uncovered platform with a railing on the roof of a building that provides outdoor amenity space and access to views.
- 2. Dimensions.
 - a. The area of a roof deck may be up to the lesser of 400 square feet or 20% of the footprint of the building.
 - b. The width of a roof deck may not exceed 50% of the building width, except on a flat roof it may extend up to the full width of the roof.
 - c. A roof deck must be set at least 5 feet back from all building edges, and 10 feet from the front elevation. This standard is waived if the parapet wall is utilized as the roof deck guardrail, provided it is of sufficient height.
- 3. Standards.
 - a. The guardrail must be constructed with posts and rails with spacing such that it does not exceed 50% opacity, except when built on a flat roof.
 - b. The guardrail may be higher than the highest point of the roof of the primary building, up to the minimum height for a guard rail required by building code.

3.3.4. Accessory Structures.

- A. General Standards.
 - 1. Definitions.
 - a. Accessory Structure. A non-enclosed structure accessory to the principal building on the lot, such as a swing set or play structure.

Version 3: 08/07/2020

- b. Accessory Building. An accessory building is a fully enclosed structure accessory to the principal building on the lot. (See Sec. 3.3.5)
- Bounding Box. The smallest rectangle that can enclose the accessory structure.

2. Accessory Structure Placement.

- Unless otherwise specified, an accessory structure may encroach any side or rear setback, provided that at least 3 feet is maintained from any lot line.
- b. Unless otherwise specified, accessory structures may be no nearer to any front lot line than the front elevation of the principal building.
- c. Unless otherwise specified, any accessory structure, exceeding a bounding box of 150 square feet, must meet the setbacks for a principal building.

B. Accessory Garden Structures.

- 1. Raised Planting Beds.
 - a. Raised planting beds may be forward of the front elevation and may encroach the front setback, provided that at least 3 feet is maintained from any front lot line.
- 2. Pergola.
 - A structure consisting of parallel colonnades supporting an open roof or girders and cross rafters, often shading an outdoor amenity area, or providing growing area for climbing plants.
 - A maximum of 1 pergola within a bounding box of 300 square feet may be located forward of the front elevation but must not be within the front setback.
 - i. A pergola within a bounding box of 300 square feet may encroach on the side and rear setbacks, provided that at least 5 feet is maintained from any lot line.

C. Accessory Art Structures.

- 1. Any artwork within any setback may not exceed 12 feet in height.
- 2. Any artwork fitting within a bounding box of 100 square feet may be forward of the front elevation and may encroach the front setback, provided that at least 5 feet is maintained from any front lot line.
- 3. Determination of whether an item qualifies as an artwork is to be made by the Director of the Mayor's Office of Arts and Culture or their designee.
- D. Accessory Athletic Structures.
 - 1. Any permanent or temporary sport court or swimming pool must meet the setback requirements for a principal building.

3.3.5. Accessory Buildings.

A. General Standards.

- 1. Definition. An accessory building is a fully enclosed structure accessory to the principal building on the lot.
- 2. Accessory buildings shall conform to the following dimensions:

Building Footprint Number of Stories Ground Story Height

Version 3: 08/07/2020

Max	Max	Max
700 sf	1.5 stories	18 ft

- No accessory building may exceed 22 feet in height from average grade to the peak of the roof.
- 3. Accessory Building Placement.
 - a. Unless noted for a specific accessory building type below, an accessory building shall be no nearer to any side or rear lot line than 5 feet, and no nearer to any front lot line than the front elevation of the principal building, unless otherwise specified for the lot type.
 - b. Accessory buildings must be separated from the principal building by at least 6 feet, measured from any surface of one to any surface of the other.
- 4. Accessory Garden Buildings.
 - a. Animal house. (e.g. dog house, horse barn)
 - Accessory buildings used for the keeping of animals must meet the setbacks for a principal building.
 - b. Greenhouse.

i.

i. Permanent greenhouses exceeding 700300 square feet must meet the setbacks for a principal building.

3.4. Design Standards

3.4.1. Building Design Standards

A. Contextual Front Setback

Notwithstanding the front setbacks identified for each zoning district, new construction must have a contextual front setback as follows:

- 1. If the subject lot is an interior lot, the minimum and maximum front setbacks are equal to the actual distances that principal structures are set back from the front lot line on the two abutting lots of the same block face. See Figure 3.1 (a).
- 2. If the subject lot is a corner lot, the minimum front setback is equal to the actual distance that the principal structure is set back from the front lot line on the abutting lot that is oriented toward the same thoroughfare.
- The contextual front setback provision does not exempt any building from complying with the maximum front setback required for each zoning district.

3.4.1. Garage Design Standards

A. Purpose.

- 1. To prevent garages from obscuring the main entrance from the street and ensure that there is a physical and visual connection between the living area of residential buildings and the street;
- 2. Ensure that the location and amount of living areas of residential buildings, as seen from the street, are more prominent than structured parking or garages;
- 3. Ensure that the main entrance for pedestrians, rather than motor vehicles, is the prominent entrance;

Version 3: 08/07/2020

- 4. Provide for a more pleasant pedestrian environment by preventing garages from dominating the views of the neighborhood from the sidewalk; and
- 5. Enhance public safety by preventing garages from blocking views of the street from inside the residence.

B. Applicability.

Garage Design Standards apply in all Residence Districts

C. Garage, defined.

An attached or detached structure designed primarily for the storage or parking of one or more automobiles. A detached garage is an accessory building (See Sec. 3.3.4).

- 1. Front Facing Garage. A garage, where the primary door or doors through which automobiles enter the garage faces the Primary Front Lot Line. On corner lots, a Front Facing Garage faces the Primary Front Lot Line.
- Side Facing Garage, A garage, where the primary door or doors through which automobiles enter the garage faces the Primary Front Lot Line at an angle between 45 and 90 degrees.
- 3. Garage Wall. Any wall enclosing a garage including that wall containing the garage entrance.

D. General Standards

1. A Front Facing Garage may be no closer to the Primary Front Lot Line than 8 feet behind the Front Elevation of the building, except as follow:

- a. A garage may be up to 6 feet in front of the Front Elevation if there is a Front Porch at the main entrance, but no closer to the Primary Front Lot Line than the Front Porch, so long as the Front Porch meets the following:
 - i. The Front Porch must be a minimum of 48 square feet in area, with no dimension less than 6 feet;
 - ii. The Front Porch must have a solid roof; and
 - iii. The roof may be no more than 12 feet above the floor of the Front Porch.
- Garage doors on a Front Facing Garage providing spaces for 2 or more motor vehicles must provide individual doors for each space at a maximum width of 9 feet.
- 3. A Side Facing Garage may be located in front of the building Front Elevation, but not within the front setback, if it meets the following:
 - a. Fenestrations on the Garage Wall elevation facing the Primary Front Lot Line, 20% minimum, 50% maximum; and
 - b. The garage roof type and roof components, if applicable, match or complement the primary building.
- 4. Where the building Front Elevation is less than 22 feet long, an attached garage is not allowed as part of that elevation.

E. Additional Standards for one-unit residential Building Types.

1. There may be no more than 700 square feet in total garage space on a lot providing for no more than 3 motor vehicles, between a maximum of one attached garage and one detached garage.

Attac	hment A

- 2. The length of an attached garage facing the Primary Front Lot Line may be up to 50% of the width of the Front Elevation or 12 feet, whichever is greater.
 - a. On corner lots, only one street- or right-of-way-facing garage wall must meet the standards of this subsection.

F. Additional Standards for residential Building Types with two-units or more.

Parking spaces in garages are counted toward the minimum number of accessory parking spaces required by Sec. 3.7. Garages may be attached or detached.

1. Attached Garages.

- a. For each residential unit, there shall be no more than one attached garage and an attached garage shall provide for no more than 2 motor vehicles.
- b. The length of an attached garage, or attached garages, facing the Primary Front Lot Line may be up to 50% of the total Front Elevation or 24 feet, whichever is greater.

2. Detached Garages. Centralized and underground garages are encouraged.

- a. The number of detached garages on a property may not exceed one half of the number of units on the property, rounded down.
- b. A detached garage of more than 700 square feet and providing for more than 3 vehicles is allowed by right if it meets the setbacks for a principal building.
- c. By Special Permit, a detached garage of more than 700 square feet may be located within the setback, provided a minimum of 5 feet from the property line is maintained.
- d. Review Criteria. In its discretion to approve or deny a Special Permit authorizing a detached garage in the setback, the Special Permit Granting Authority must find the application meets the following criteria:
 - i. The criteria for all Special Permits specified in Sec. 11.4.3.
 - ii. Design and siting are compatible with the neighborhood and adjacent residential properties.
 - iii. Strategies such as screening, landscaping, and window placement reduce effects on neighboring properties.

G. Exemptions.

- 1. In R1 districts where the house is more than 70 feet from the Primary Front Lot Line are exempt from the standards of this section.
- 2. Garages on lots which slope up or down from the Primary Front Lot Line with an average slope of 20% or more are exempt from the standards of this subsection.

3.5. Alternate Lot/Building Configurations

3.5.1. Rear Lots

A. Purpose. The intent of this section is to diversify housing choices in the city while respecting the residential character and scale of existing neighborhoods. Rear Lot development allows for particularly deep residential lots to create an additional residential unit that is subordinate to the principal building.

Version 3: 08/07/2020

A.<u>B.</u>Defined. A lot that has no or substandard frontage on a street, which has access to a street by either:

- 1. A "flag pole" or "pan-handle" shaped portion of the lot that is narrower than the minimum lot width and has street frontage, or
- 2. An easement over an adjoining lot that has street frontage.

B.C. Standards.

- 1. A rear lot may only be created from an interior lot.
- 2. A rear lot must meet the lot frontage, lot depth, setback, and lot coverage standards of the existing interior lot and the proposed rear lot.
- 3. The front lot line of a rear lot may be either:
 - a. The rear lot line of the adjoining lot fronting the street; or
 - b. A lot line parallel to the driveway and perpendicular to the street as designated by the property owner at the time of the special permit application.
 - c. Minimum lot frontage is measured along this line.
- 4. No newly-created rear lot may create a non-conformity on the front lot. If the front lot does not have an existing principal building or is proposed for development/ redevelopment at the same time as the creation of the rear lot, the following minimum depth for the front lot is required in each district:

a. Residence 1:	100 ft
b. Residence 2:	75 ft
cResidence 3:	75 ft
e.d. Residence 4:	75 ft
d.e. Neighborhood General:	100 ft

- 5. A building type placed on a rear lot configured according to 3.6.1.B.3.a must be placed such that no more than 50% of the building width is behind the building on the lot fronting the street, as viewed in a direct line from the existing interior lot and the proposed rear lot.
- 6.5. Only a House C building type may be placed on a rear lot.
- C.D. Review Criteria. The creation of a rear lot requires a special permit from the Planning Boarddesignated Special Permit Granting Authority in accordance with the procedures described in Article 11. In its discretion to approve or deny a special permit authorizing the creation of a rear lot, the Special Permit Granting Authority must find that the application meets the following criteria:
 - 1. The criteria for all Special Permits specified in Sec. 11.4.3.
 - 2. Design and landscaping are compatible with the neighborhood and adjacent properties.
 - Landscaping and other screening strategies serve to clearly delineate the private yards of the proposed dwelling on the rear lot and that of buildings on abutting lots.
 - 4. Access to the rear lot is sufficient to accommodate public safety needs.

3.5.2. Multi-Unit Conversion

Version 3: 08/07/2020

A. Purpose. The intent of this section is to diversify housing choices in the city while respecting the residential character and scale of existing neighborhoods by incentivizing the conversion of existing single-family building types into multi-family structures with minimal exterior alterations allowed.

B. Building Types.

The following building types may be altered or renovated to increase the number of residential units up to the maximum permitted by Sec. 3.5.2.C herein:

- 1. House A (Sec. 3.2.3)
- 2. House B (Sec. 3.2.4)
- 3. House D (Sec. 3.2.6)

An existing House A or Civic building type may be altered or renovated to install or increase the permitted number of residential units by special permit in accordance with the procedures described in Article 11.

- C. No exterior alterations of the structure are allowed, except:
 - 1. Building Components (See Sec. 3.3); or
 - +2. Those necessary to comply with applicable Health, Building, and Fire codes
- D.—The Special Permit Granting Authority is determined by the scale of the project (See Secs. 3.1).

The building must have been built at least 10 years prior to the date of application.

E.<u>D.</u> The maximum number of residential units allowed in a building is subject to the following residential unit factors:

- 1. Base RU Factor = <u>1200</u>1250
- 2. 100% Affordable/Sustainable Design Standard RU Factor = 900
- F.<u>E.</u> Development Review. Depending on the scale, a Multi-Unit Conversion may be by-right or require a Special Permit.
 - 1. By Right. A Multi-Unit Conversion is by-right if it includes no more than 6 dwelling units.
 - 2. By Special Permit. Multi-Unit Conversions with more than the by right number of units require a special permit. The Special Permit Granting Authority is determined by the scale of the project in accordance with Sec. 3.1.1.D.
 - a. Review Criteria. In its discretion to approve or deny a special permit authorizing multi-unit conversion of an existing building, the Special Permit Granting Authority must find that the application meets the following criteria:
 - The criteria for all Special Permits specified in Sec. 11.4.3.
 - Preservation of the existing building's design integrity, with special attention to important historic features or components of the building.
 - iii. Design and landscaping are compatible with the neighborhood and adjacent properties.
 - iv. Preservation and/or enhancement of landscaped areas and trees, especially to serve as a buffer to neighboring lots.

Version 3: 08/07/2020

 On and Ooff-street parking available provides an adequate supply of parking (Sec. 3.7drawing guidance from existing standards in the Newton Zoning Ordinance) while also minimizing the presence of large parking areas and extensive areas of pavement.

3.5.3. Courtyard Cluster

- A. Purpose. The intent of this section is to provide an alternative housing option that promotes community interaction through compact living clustered around a semi-private shared open space. Because of the smaller than typical residential building types, Courtyard Cluster development is meant to provide a non-subsidized form of housing that is generally less expensive than similar rental units in multi-family buildings. Courtyard Clusters can provide flexibility for families as their needs change over time and, in particular, provide options for seniors looking to downsize.
- A.<u>B.</u> Defined. A series of smaller than typical residential building types surrounding a shared courtyard green space. The Courtyard Cluster is scaled to fit within neighborhoods of residential building types and provide units that are smaller than average for the area in a setting where some features, like parking and outdoor amenity spaces, are located in common facilities.

B.C. Standards.

1. Lot Standards.

District	Lot Size	Lot Frontage	Lot Coverage
	Min	Min	Max
R1	1 ac	50 ft	30%
R2	1 ac	50 ft	40%
R3	. 75 ac	50 ft	50%
<u>R4</u>	<u>.75 ac</u>	<u>50 ft</u>	<u>50%</u>
Ν	.75 ac	50 ft	60%

2. Building Types and Additional Standards. The following building types may be used in a courtyard cluster. Unless varied by the standards listed here, all other standards for each building type apply.

District	Building Types	Footprint Limits Max.
Residence 1	House C	1200 sf
nesidence i	House D	1400 sf
Residence 2	House C House B	1200 sf
Residence 3	House C House B Two-Unit Residence	1200 sf
Residence 4	House C House B <u>Duplex</u> T wo Unit Residence	1200 sf
Neighborhood General	House B House C <u>Duplex</u> T wo-Unit Residence	House B:, House C, and Duplex: 1200 sf Triple Decker:1400 sf

Attachment A Version 3: 08/07/2020 Triple Decker3-Unit Building 3. Buildings must front the courtyard or the public street. No building may orient a rear wall to the courtyard or street. 4. Courtyard Requirements. a. A minimum of 400 square feet per unit of courtyard is required with a minimum width and depth of 20 feet. b. At least 50% of the buildings must abut the courtyard. c. All buildings must be within 60 feet of the courtyard as measured from the front door to the edge of the courtyard. d. The courtyard must have buildings abutting at least two sides. 5. Courtyard clusters may not contain streets. 6. Driveways may not be located between any building and the court. 7. Parking. a. Parking may be located in or under a building, in a surface lot, or in detached garages, provided that parking is screened from view from adjoining properties and the street. b. Parking may be located between any two buildings and a rear or side lot line 8. An existing House A, House B, House C, House D, Two-Unit Residence, 3-Unit Building, or Shop House which may be non-conforming with respect to the standards of this section, shall be permitted to remain, but the extent of the nonconformity with the courtyard cluster requirements may not be increased. G.D. Review Criteria. A Courtyard Cluster requires a Special Permit in accordance with the procedures described in Article 11. In its discretion to approve or deny a special permit authorizing a courtyard cluster, the Special Permit Granting Authority must find that the application meets the following criteria: 1. The criteria for all Special Permits specified in Sec. 11.4.3. 2. Design and landscaping are compatible with the neighborhood and adjacent properties. 3. The landscaped areas and trees are preserved and/or enhanced, especially to serve as a buffer to neighboring lots. 4. On and Ooff-street parking available provides an adequate supply of parking (drawing guidance from existing standards in the Newton Zoning OrdinanceSec. 3.7) while also minimizing the presence of large parking areas and extensive areas of pavement. 3.5.4. Multi-Building Assemblage A. Purpose. The intent of this section is to allow multiple principle building types to be built on a single lot. Buildings in an assemblage present and function as individual structures with varied character in order to lend visual interest and vibrancy to the mixed-use areas in which they are built. B. Assemblage, defined. An assemblage is a series of attached or related detached buildings, assembling multiple principal building types on one lot, or a series of

connected lots.

C. Standards.

Multi-building Assemblage is allowed in the Neighborhood General (N) district in accordance with the following standards:

- 1. All lot standards must be met.
- 2. Buildings may be attached within the setbacks.
- Each building in the assemblage must meet the standards for a building type allowed in the Neighborhood General District.
- 4. Townhouse Sections must be in a series of at least 23 but no more 8 sections.
- 5. All building front elevations must front on private- or public-ways.
- 6. If buildings are attached, the front elevation setbacks from the front lot line must vary after every 3 adjacent buildings by at least 4 feet.
- All buildings must have individual entrances. Except as allowed below, no building may be accessed through an adjacent building.
 - a. Underground parking may be connected and shared.
 - b. Ground floor non-residential spaces may be combined between adjacent buildings.
 - c. Floor-to-floor connections on upper stories may be allowed between attached buildings in an assemblage by special permit in accordance with Sec. 3.2.2. In addition to the criteria described in Article 11, the Special Permit Granting Authority shall consider the purpose of this section 3.5.4.
- 8. No more than 2 adjacent buildings, with the exception of a series of townhouses, may have the same primary roof orientation and/or type.
- Each assemblage with a mix of commercial and residential uses with a total of more than 60 dwelling units must contain a minimum of 1 public gathering space adjacent to a public-way, in accordance with Sec. 2.10.
- D. Development Review. Depending on the scale, a Multi-Building Assemblage may be by right or require a special permit.
 - 1. By Right. An assemblage is by-right if it includes no more than <u>68</u> dwelling units or 8,000 square feet of commercial space.
 - By Special Permit. Multi-building assemblages with more than the by right number of units or square footage of commercial space require a special permit. The Special Permit Granting Authority is determined by the scale of the project in accordance with Sec. 3.1.1.D.
 - a. Review Criteria. In addition to the criteria described in Article 11, the Special Permit Granting Authority shall consider the purpose of this Sec. 3.5.4.

3.6. Allowed Uses.

- 3.6.1. General Standards for Allowed Uses in the Residence Districts.
 - A. Permitted Uses
 - 1. The use of real property is subject to the provisions of Article 9 Use Regulations.
 - 2. Uses are permitted as specified in Sec. 3.6.2.
 - 3. Use categories not expressly authorized are prohibited.

Version 3: 08/07/2020

- 4. Uses permitted by Special Permit require additional development review in accordance with Article 9 and Article 11.
- 5. Number of residential units allowed and the size of building permitted is subject to the Building Type rules in Sec. 3.2.

B. Adaptive Reuse of Existing Buildings

The use of any principal building constructed before the effective date of this Ordinance may be changed by Special Permit from the <u>determined Special Permit Granting</u> <u>AuthorityPlanning Board</u> to include any use within the following principal use categories in accordance with the table in 3.6.2 and according to the requirements and processes of Article 9 and Article 11.

- 1. The following use categories are allowed:
 - a. Arts Exhibition
 - b. Art Sales & Services
 - c. Community Center
 - d. Museum
 - e. Shared Workspaces & Arts Education
 - f. Restaurant/Café
 - g. General Office
- 2. Review Criteria. In its discretion to approve or deny a special permit authorizing an adaptive reuse of an existing building, the Special Permit Granting Authority must find that the application meets the following criteria:
 - The criteria for all Special Permits specified in Sec. 11.4.3.
 - b. Design, landscaping, and property management strategies are compatible with the neighborhood and adjacent residential properties.
 - c. Location relative to the transportation system, ensuring that the proposed customer base, clients, and/or suppliers, can readily get to the proposed location while minimizing disruption to the neighborhood.
 - d. On and off-street parking available provides an adequate supply of parking (drawing guidance from existing standards in the Newton Zoning Ordinance) while also minimizing the presence of large parking areas and extensive areas of pavement.
 - e. Preservation and/or enhancement of landscaped areas and trees, especially to serve as a buffer to neighboring lots.

C. Permitted Accessory Uses.

- 1. The use of real property is subject to the provisions of Article 9 Use Regulations.
- 2. Accessory Uses permitted by Special Permit require additional development review in accordance with Article 9 and Article 11.

3.6.2. Use Table.

The following use categories and specific uses are permitted in the Residence Districts:

Use Category Specific Use	R1	R2	R3	<u>R4</u>	N	Definitions & Use Specific Standards
------------------------------	----	----	----	-----------	---	---

Commented [ZL6]: City staff is working with the Economic Development Director and other Boards/Commissions on guidance of how to update this regulation.

Version 3: 08/07/2020

Residential Use Categories						
Household Living Uses	Р	Р	Р	<u>P</u>	Р	
Group Living Uses (except as follows)	SP	SP	SP	<u>SP</u>	SP	
Community / Group Residence	Р	Р	Р	<u>P</u>	Р	
Dormitory, Student Residences	SP	SP	SP	<u>SP</u>	SP	
Lodging House	N	Ν	SP	<u>SP</u>	SP	
 Nursing Home / Assisted Living Facility 	SP	SP	SP	<u>SP</u>	SP	
Arts & Creative Enterprise Use Categories						
Artisan Production Uses	N	N	N	<u>SP</u>	Р	
Arts Exhibition Uses	SP	Ν	Ν	N	SP	
Arts, Sales & Service Uses	SP	SP	SP	<u>SP</u>	Р	
Shared Workspaces & Arts Education Uses	SP	Ν	Ν	<u>SP</u>	SP	
Work/Live Creative Studio Uses	N	Ν	N	<u>SP</u>	Р	
Civic & Institutional Use Categories						
Community Center Uses	SP	SP	SP	<u>SP</u>	SP	
Minor Utility Uses	SP	SP	SP	<u>SP</u>	SP	
Major Utility Uses	SP	SP	SP	<u>SP</u>	SP	
Museum Uses	SP	SP	SP	<u>SP</u>	SP	
Private, Non-profit Club or Lodge Uses	SP	SP	SP	<u>SP</u>	SP	
Public Service Uses	Р	Р	Р	<u>P</u>	Р	
Religious & Educational Uses Protected by M.G.L. 40A. Sec. 3	L	L	L	L	L	
Commercial Service Use Categories						
Animal Service Uses (as noted below)	-	-	-		-	
Veterinarian	Ν	Ν	N	<u>N</u>	SP	
Banking & Financial Service Uses	N	Ν	N	<u>N</u>	SP	
Building & Home Repair Service Uses	Ν	Ν	Ν	N	Р	
Business Support Service Uses	N	Ν	N	<u>N</u>	Р	
Day Care Service Uses (as noted below)				=		
Adult Day Care Center	SP	SP	SP	<u>SP</u>	SP	
 Child Day Care Center 	Р	Р	Р	<u>P</u>	Р	
Educational Institution Uses	SP	SP	SP	<u>SP</u>	SP	
Maintenance & Repair of Consumer Goods Uses	Ν	Ν	Ν	N	SP	

Version 3: 08/07/2020

Personal Service Uses (as noted							
below)	-	-	-		-		
Funeral Home	N	N	N	N	Р		
Health Care Provider	N	N	N	N	SP		
Eating and Drinking Use Categories							
Restaurant/Café Uses	SP	SP	SP	<u>SP</u>	SP		
Lodging Use Categories							
Bed & Breakfast Uses	SP	SP	SP	<u>SP</u>	SP		
Motor Vehicle-Oriented Use Categories							
Motor Vehicle Parking Uses (as noted below)							
Off-Site Accessory Parking	N	Ν	N	N	SP		
Office Use Categories							
Co-Working Uses	N	N	N	N	Р		
General Office Uses	SP	SP	SP	<u>SP</u>	Р		
Open Space Use Categories							
Farming Uses	Р	Р	Р	P	Р		
Community Gardening	Р	Р	Р	P	Р		
Private Cemetery Uses	Р	Р	Р	P	Р		
Resource Extraction Uses	SP	SP	SP	SP	SP		
Retail Sales Use Categories							
Consumer Goods Uses (Except as Follows)	N	N	N	<u>N</u>	Р		
 Fresh Food Market or Grocery Store 	Ν	N	N	N	Р		
Farmer/Vendor Market	N	Ν	N	N	Р		
Accessory Uses	R1	R2	R3	<u>R4</u>	N		
Uses typically found as accessory to permitted principal uses.	Р	Р	Р	<u>P</u>	Р		
Uses typically found as accessory to household living.	Ρ	Р	Р	<u>P</u>	Р		
Accessory Apartment							
Internal	Р	Р	Р	P	Р		
Detached	SP	SP	SP	<u>SP</u>	SP		
A.T.M.	Ν	N	N	N	Р		
Car Share & Bike Share	Ν	N	N	<u>SP</u>	Р		
Commercial Vehicle Parking	Р	Р	Р	<u>P</u>	Р		
Home Business Uses	Р	Р	Р	P	Р		
Day Care	Р	Р	Р	P	Р		
Short Term Rental	Р	Р	Р	P	Р		
\mathbf{P} = Permitted, \mathbf{N} = Not Allo			th Limitati	one CP -	Special P	ormit	

Version 3: 08/07/2020

3.7. Parking Requirements in the Residence Districts.

3.7.1. General Standards.

A. Required Accessory Parking Spaces.

Vehicular and bicycle parking must be provided as specified in Sec. 3.7.3, except as follows:

- 1. 1- and 2-unit residential buildings are exempt from the requirements of Sec. 3.7.3.
- 2. Ground story non-residential uses with 5,000 square feet or less of gross leasable floor area are exempt from the requirements of Sec. 3.7.3.
- 3. There are no parking requirements for accessory uses.
- 4. Parking may be shared between uses on the same lot and buildings within 500 linear feet as measured along the street in accordance with Article 8.
- One on-street parking space, where permitted, for every 20 feet of lot width may be counted toward any minimum parking requirement <u>for all allowed use</u> <u>categories</u>, <u>except residential use categories</u>.

B. Vehicular Parking Space Types.

Accessory motor vehicle parking spaces may be provided as off-street surface parking spaces, structured parking spaces, and on-street parking spaces.

C. Unbundled Market Rate Parking.

- 1. Off-street motor vehicle parking spaces must be rented, leased, or sold as a separate option rather than a requirement of the rental, lease, or purchase of a residential unit or non-residential floor space.
- Bicycle parking must be provided at no cost or fee to customers, visitors, employees, tenants, and residents.

D. Parking Design.

The design of all parking is subject to Article 8 of this Ordinance.

E. Driveway Access.

1. Driveways must be paved with paving stones, grass pavers, pervious concrete, or porous asphalt unless graded to direct runoff onto onsite permeable areas or granted a waiver by the City Engineer to mitigate adverse site conditions.

a. Ribbon driveways are highly encouraged

- 2. Ribbon Driveways must have paved tracks that are at least 2 feet in width and 5 feet on center with an unpaved area that is at least 3 feet in width.
- 3. Driveways may provide access from a front, side, or rear lot line and may be located within required front or rear setback areas. Driveways may be located within the required side setback area provided the driveways are located at least 3 feet from the side lot line.
- 4. No parking stall may be located within any required setback area, with the exception that up to 2 parking stalls may be located in a side setback area. No parking stall may be located between the building front elevation and the street.
- 5. For a minimum of 10 feet measured from the lot line where the driveway is accessed into the lot, driveways may be no wider than 10 feet if providing one-way access to a parking area for residential Building Types with eight-units or less and

	Building Types with nine-units or more.	
	a. Driveways widths may increase beyond the minimum 10 feet measured from the lot line where the driveway is accessed to allow for motor vehicles to back-in and back-out.	
<u>6.</u>	Driveways may provide access in whole or in part on or across an abutting lot(s), provided that an access easement exists among all affected property owners.	
7.	Only one curb cut is permitted per Lot, except:	
	a. A maximum of two curb cuts are permitted on a Lot with a residential Building Type with two-units or more, when a minimum distance of 35 feet between each curb cut is maintained.	
	 <u>b.</u> Corner Lots and Through Lots may have a maximum of one curb cut per <u>Front Lot Line.</u> 	
<u>8.</u>	Curb cuts must be located to minimize conflict with pedestrians, bicyclists, and motor vehicles on the thoroughfare they provide access to and from.	
	a. Curb cuts for residential driveways should be at least 20 feet from an unsignalized intersection and at least 40 feet from a signalized intersection.	
<u>9.</u>	Curb cuts may be no wider than 12 feet if providing one-way access to a parking area for residential Building Types with eight-units or less and no wider than 22 feet if providing two-way access to a parking area for residential Building types with nine-units or more, excluding flares or returned curbs.	
<u>10</u>	. The grade, cross slope, and clear width of the walkway of a sidewalk must be maintained between the driveway apron and the abutting driveway. The appearance of the walkway (i.e. scoring pattern or paving material) must indicate that, although a vehicle may cross, the area traversed by a vehicle remains part of the sidewalk.	

no wider than 20 feet if providing two-way access to a parking area for residential

F. Off-site Parking on a Contiguous Lot.

Required accessory vehicular parking spaces, excluding required parking for disabled persons, may be provided on a contiguous lot under the same ownership as the lot that the parking will serve with a Special Permit.

- 1. The following additional standards apply:
 - Pedestrian access to off-site vehicular parking must be via a paved sidewalk or walkway.
 - b. A lease, recorded covenant, or other comparable legal instrument guaranteeing long term use of the site must be provided to the Special Permit Granting Authority or Commissioner of Inspectional Services, as appropriate, and executed and filed with the Registry of Deeds.

3.7.2. Parking Relief

Attachment A

- A. Relief from the number of required accessory parking spaces in Sec. 3.7.3. requires a special permit from the <u>determined Special Permit Granting AuthorityPlanning Board</u>.
- B. Review Criteria. In its discretion to approve or deny a special permit authorizing relief from the parking standards of Sec. 3.7.3, the Special Permit Granting Authority must find that the application meets the following criteria:
 - 1. The supply and demand of on-street parking in the neighborhood is adequate, as determined through a parking study.

Article 3 - Page 44

Version 3: 08/07/2020

- 2. Mobility management programs and services have been provided by the applicant to reduce the demand for parking.
- 3. There is availability and access to public transportation options.
- 4. That parking provided in excess of any maximum permitted <u>must be paved with</u> paving stones, grass pavers, pervious concrete, or porous asphalt. does not result in the increase in impervious lot area.

3.7.3. Required Number of Accessory Parking Spaces.

The following standards for accessory bicycle and motor vehicle parking spaces are associated with the use categories permitted in the Residence Districts:

	Bicycle	Parking	Motor	Vehicle	
Use Category	Short	Long	Min	Max	
Specific Use	(min)	(min)		Max	
Residential Use Categories	1	1	1		
Household Living Uses	-	0.5 / DU	1.0 / DU	2.0 / DU	
Group Living Uses	0.5 / DU	0.1 / DU	1.0 / DU	2.0 / DU	
Arts & Creative Enterprise Use Cate	egories				
Artisan Production Uses	-	1.0 / 2,500 sf	1.0 / 1,000 sf	2.0 / 1,000 sf	
Arts Exhibition Uses	1.0 / 10,000 sf	1.0 / 3,000 sf	1.0 / 1,000 sf	4.0 / 1,000 sf	
Arts, Sales & Service Uses	1.0 / 10,000 sf	1.0 / 3,000 sf	1.0 / 1,000 sf	4.0 / 1,000 sf	
Shared Workspaces & Arts Education Uses	1.0 / 10,000 sf	1.0 / 3,000 sf	1.0 / 1,000 sf	4.0 / 1,000 sf	
Work/Live Creative Studio Uses	0.5 / DU	0.1 / DU	1.0 / DU	2.0 / DU	
Civic & Institutional Use Categories	1	1			
Community Center Uses	1.0 / 5,000 sf	1.0 / 2,500 sf	2.0 / 1,000 sf	5.0 / 1,000 sf	
Minor Utility Uses	n/a	n/a	n/a	n/a	
Major Utility Uses	-	-	-	-	
Museum Uses	1.0 / 10,000 sf	1.0 / 3,000 sf	2.0 / 1,000 sf	5.0 / 1,000 sf	
Private, Non-profit Club or Lodge Uses	1.0 / 5,000 sf	1.0 / 2,500 sf	2.0 / 1,000 sf	4.0 / 1,000 sf	
Public Service Uses	-	-	-	-	
Religious & Educational Uses Protected by M.G.L. 40A. Sec. 3	1.0 / 1,000 sf	1.0 / 2,500	2.0 / 1,000 sf	8.0 / 1,000 sf	
Commercial Services Use Categories					
Animal Services Uses	1.0 / 5,000 sf	1.0 / 2,500 sf	2.0 / 1,000 sf	3.5 / 1,000 sf	
Banking & Financial Services Uses	1.0 / 5,000 sf	1.0 / 2,000 sf	1.5 / 1,000 sf	3.5 / 1,000 sf	
Building & Home Repair Service Uses	-	1.0 / 2,500 sf	1.0 / 1,000 sf	2 / 1,000 sf	

Version 3: 08/07/2020

Business Support Service Uses	1.0 / 2,000 sf	1.0 / 2,500 sf	1.0 / 1,000 sf	3.0 / 1,000 sf	
Day Care Service Uses	1.0 / 5,000 sf	1.0 / 1,000 sf	1.5 / 1,000 sf	3.0 / 1,000 sf	
Educational Institution Uses	1.0 / 1,000 sf	1.0 / 2,000 sf	1.0 / 1,000 sf	4.0 / 1,000 sf	
Maintenance & Repair of Consumer Goods Uses	1.0 / 5,000 sf	1.0 / 2,500 sf	1.0 / 1,000 sf	3.0 / 1,000 sf	
Personal Service Uses	1.0 / 1,000 sf	1.0 / 2,500 sf	2.0 / 1,000 sf	4.0 / 1,000 sf	
Eating and Drinking Use Categorie	S				
Restaurant/Café Uses	1.0 / 2,000 sf	1.0 / 2,000 sf	4.0 / 1,000 sf	8.0 / 1,000 sf	
Lodging Use Categories					
Bed & Breakfast Uses	-	-	1.0 / bedroom	3 + 1.0 / bedroom	
Motor Vehicle Oriented Uses					
Motor Vehicle Parking Uses	-	-	-	-	
Office Use Categories					
Co-Working Uses	1.0 / 5,000 sf	1.0 / 2,000 sf	1.5 / 1,000 sf	3.5 / 1,000 sf	
General Office Uses	1.0 / 5,000 sf	1.0 / 2,000 sf	1.0 / 1,000 sf	2.5 / 1,000 sf	
Open Space Use Categories					
Farming Uses	-	-	-	-	
Private Cemetery Uses	-	-	-	-	
Resource Extraction Uses	-	-	-	-	
Retail Sales Use Categories	·		·		
Consumer Goods Uses	1.0 / 2,000 sf	1.0 / 2,500 sf	1.0 / 1,000 sf	3.0 / 1,000 sf	

Zoning Redesign Article 3 - Residence District, Change Log

The table below represents the revisions and updates made to Article 3 - Residence Districts from the draft shared in the March 9, 2020 ZAP memo, titled **Version 2 - 02/28/20**. The original draft of Article 3 - Residence Districts was released in October 2018.

Previous Recommendation	Proposed Recommendation	Goal, Problem Addressed, or Reasoning
Table specified the Special Permit Granting Authority depending on the scale/threshold of proposed development	Make this a [Reserved] section to be discussed as part of the larger discussion on Article 11 - Administration	To simplify and streamline the permitting review process remains an overall goal. However, attempting to tackle development review and overhauling the zoning code at the same time does not allow for the necessary focus each item needs individually.
Lot and Setback Standards were split into two different bullets. "Contextual Front Setback (sec. 3.4.1.A)" states as a rule.	Combine 3.1.2.C (Lot Standards) and 3.1.2.D (Setback Standards) into one bullet titled "Dimensional Standards". Remove "Contextual Front Setback" and instead make the minimum- maximum range of front setback the rule.	"Dimensional Standards" is the language used in the current Zoning Ordinance. Being consistent with language, when possible, will simplify the transition to the new code. Similarly, Contextual Front Setback is an option found in the current Zoning Ordinance. Making it a rule in the draft is not necessary because each district sets a minimum and a maximum front setback (range), that is contextual. This recommendations simplifies the code.
Allow for the alternative lot/building configuration development of Courtyard Cluster in R1 See 3.1.2.C-3.1.2.D "Dimensional Standards" and	Remove the alternative lot/building configuration development of Courtyard Cluster in R1 See 3.1.2.C-3.1.2.D "Dimensional Standards" and	As it relates to the overall goals, and comments received at ZAP meetings, the Planning Department recommends that Courtyard Cluster development be focused in areas close to public transit and village centers See 3.1.2.C-3.1.2.D "Dimensional Standards" and
"Contextual Front Setback"	"Contextual Front Setback"	"Contextual Front Setback"
	Table specified the Special Permit Granting Authority depending on the scale/threshold of proposed development Lot and Setback Standards were split into two different bullets. "Contextual Front Setback (sec. 3.4.1.A)" states as a rule. Allow for the alternative lot/building configuration development of Courtyard Cluster in R1 See 3.1.2.C-3.1.2.D "Dimensional Standards" and	Table specified the Special Permit Granting Make this a [Reserved] section to be discussed as Authority depending on the scale/threshold of part of the larger discussion on Article 11 - Administration Administration Combine 3.1.2.C (Lot Standards) and 3.1.2.D Setback Standards were split into two different bullets. "Contextual Front Setback (sec. Combine 3.1.2.C (Lot Standards) and 3.1.2.D 3.4.1.A)" states as a rule. Combine 3.1.2.C (Lot Standards) and 3.1.2.D Allow for the alternative lot/building configuration Remove the alternative lot/building configuration Allow for the alternative lot/building configuration Remove the alternative lot/building configuration Allow for the alternative lot/building configuration Remove the alternative lot/building configuration development of Courtyard Cluster in R1 See 3.1.2.C-3.1.2.D "Dimensional Standards" and

Section	Previous Recommendation	Proposed Recommendation	Goal, Problem Addressed, or Reasoning
	Special Permit criteria language for allowing	Special Permit criteria language for allowing House Type D in R2 changed to, "the site and building as designed, constructed, and operated	New language is clearer and pulls from recent updates to the Criterion 5 language. Added criteria focused on sustainability acknowledges
3.1.3.E.2.b.i ii	i House Type D in R2 stated, "methods to address energy efficiency are sufficiently employed."	will contribute significantly to the efficient use and conservation of natural resources and energy."	,
3.1.3.E.1.c	See 3.1.2.E.1.c "Courtyard Cluster"	See 3.1.2.E.1.c "Courtyard Cluster"	See 3.1.2.E.1.c "Courtyard Cluster"
3.1.4.C - 3.1.4.D	See 3.1.2.C-3.1.2.D "Dimensional Standards" and "Contextual Front Setback"	See 3.1.2.C-3.1.2.D "Dimensional Standards" and "Contextual Front Setback"	See 3.1.2.C-3.1.2.D "Dimensional Standards" and "Contextual Front Setback"
3.1.4.E.1.c	See 3.1.2.E.1.c "Courtyard Cluster"	See 3.1.2.E.1.c "Courtyard Cluster"	See 3.1.2.E.1.c "Courtyard Cluster"
3.1.5.C -	See 3.1.2.C-3.1.2.D "Dimensional Standards" and	See 3.1.2.C-3.1.2.D "Dimensional Standards" and	See 3.1.2.C-3.1.2.D "Dimensional Standards" and
3.1.5.D	"Contextual Front Setback"	"Contextual Front Setback"	"Contextual Front Setback"
3.1.5.C	Minimum Lot Frontage = 40ft, Side Setback = 7.5ft, Rear Setback = 15ft	Minimum Lot Frontage = 50ft, Side Setback = 10ft, Rear Setback = 20ft	R4 was created following the build-out analysis and the standards used utilized the Oct. 2018 R3 standards. The revised standards better reflect the intent and purpose of R4, which is to allow for development forms and patterns that further act as a transition between the larger lot/less dense residential neighborhoods (R1) to the smaller lots/more dense residential neighborhoods (N).
			Increasing diverse housing opportunities,
		Add Multi-Building Assemblage (Sec. 3.5.4) as an	especially near public transportation/village

Section	Previous Recommendation	Proposed Recommendation	Goal, Problem Addressed, or Reasoning
3.1.6.C	Front Setback = 5ft (min.), Side Setback = 10ft, Rear Setback = 20ft	Front Setback = 0ft (min.), Side Setback = 7.5ft, Rear Setback = 15ft	The recommended changes to setback requirements within the N district more closely align with the goal of providing more housing opportunities closest to village centers and public transit in a form is appropriate for these transition areas between residential neighborhoods and village centers.
3.1.6.C -	See 3.1.2.C-3.1.2.D "Dimensional Standards" and	See 3.1.2.C-3.1.2.D "Dimensional Standards" and	See 3.1.2.C-3.1.2.D "Dimensional Standards" and
3.1.6.D	"Contextual Front Setback"	"Contextual Front Setback"	"Contextual Front Setback"
2 2 2	Allow for a Special Permit to vary the dimensional	Remove the ability to ask for a Special Permit to vary the dimensional standards of any Building Type. Instead, use Building Components as a more predictable, yet still flexible, manner to go beyond the allowed Building Type dimensional standards	mechanism to allow for development then the
3.2.2	standards of any Building Type	the allowed Building Type dimensional standards	Special Permit process.

Section	Previous Recommendation	Proposed Recommendation	Goal, Problem Addressed, or Reasoning
3.2.3.B	(a) Set minimum and maximum building width and depth standards. (b) Allow for an increase to the maximum footprint by Special Permit of 600 sf	(a) Remove minimum and maximum building width and depth standards. (b) Remove allowance for an increase to the maximum footprint by Special Permit of 600 sf	(a&b) Simplify and streamline the permitting review process. The building widths and depths proposed are not based on existing conditions in Newton, or building best practices. Other standards in place, like lot coverage, setbacks, and frontage buildout achieve the desired result of having building relate to the street. (b)Building Components are proposed to offer the controlled flexibility necessary for existing homes to reasonable evolve as homeowners needs change, and for new homes to have more articulation and feel less "boxy".
3.2.3.C	Remove fenestration on the front elevation requirements	Put back fenestration on the front elevation requirements	Though building code does require certain amounts of fenestration along the building, zoning should have additional standards to contribute to Newton's goal of development that creates the desired look and feel of its residential neighborhoods. Fenestrations greatly contribute to this. The allowable range is large enough for appropriate flexibility.

Section	Previous Recommendation	Proposed Recommendation	Goal, Problem Addressed, or Reasoning
Section	Previous Recommendation	Proposed Recommendation	doar, Problem Addressed, of Reasoning
3.2.3.E.2	Allow a maximum of 1 Residential Unit within this House Type.	Allow a maximum of 2 Residential Unit within this House Type.	Increasing diverse housing opportunities, while also ensuring that new development appropriately relates to the existing neighborhood. The allowed building form remains the same, which is based on the existing building in Newton. This is recommended as an option, not a requirement. New development, or renovations, of this building type can have 1 residential unit.
			This regulation requirement of outdoor amenity space is appropriate for larger development types
3.2.3.E.3 (old)	Require outdoor amenity space 1/dwelling unit	Remove requirement of outdoor amenity space 1/dwelling unit	that allow for more units. For this House Type it is an example of overregulation.
3.2.3.E.E (new)	New item	Cap the amount of allowed Building Components that can increase Building Footprint beyond the allowable maximum to 25%	The cap of 25% allows enough flexibility for existing homes, and new construction, with large enough lots to add habitable space, but not so much that the resulting development does not contextually fit within its neighborhood. The Planning Department recommends 25% because this allows a development to become as large as most existing building in Newton of the same Building Type (i.e. contextual).
3.2.4.B	See 3.2.3.B "Building Dimensional Standards"	See 3.2.3.B "Building Dimensional Standards"	See 3.2.3.B "Building Dimensional Standards"
3.2.4.C	See 3.2.3.C "Fenestration"	See 3.2.3.C "Fenestration"	See 3.2.3.C "Fenestration"

(old)See 3.2.3.E.3 (old) "Outdoor Amenity Space"See 3.2.3.E.3 (old) "Outdoor Amenity Space"See 3.2.3.E.3 (old) "Outdoor Amenity Space"3.2.4.E.3See 3.2.3.E.3 (new) "Building Component (new)See 3.2.3.E.3 (new) "Building Component Allowance"See 3.2.3.E.3 (new) "Building Component Allowance"See 3.2.3.E.3 (new) "Building Component Allowance"	Section	Previous Recommendation	Proposed Recommendation	Goal, Problem Addressed, or Reasoning
for this Building Type to utilize Multi-Unit- Conversion recommend this Building Type be included in Multi-Unit Conversion. 3.2.4.E.2 See 3.2.3.E.3 (old) "Outdoor Amenity Space" See 3.2.3.E.3 (old) "Outdoor Amenity Space" 3.2.4.E.3 See 3.2.3.E.3 (old) "Outdoor Amenity Space" See 3.2.3.E.3 (old) "Outdoor Amenity Space" 3.2.4.E.3 See 3.2.3.E.3 (old) "Outdoor Amenity Space" See 3.2.3.E.3 (new) "Building Component (new) See 3.2.3.E.3 (new) "Building Component See 3.2.3.E.3 (new) "Building Component 3.2.5.8 See 3.2.3.8. "Building Dimensional Standards" See 3.2.3.8. "Building Dimensional Standards" See 3.2.3.8. "Building Dimensional Standards" 3.2.5.2 See 3.2.3.C. "Fenestration" See 3.2.3.8. "Building Component See 3.2.3.8. "Building Dimensional Standards" 3.2.5.5.2 See 3.2.3.5.2 "housing choice" See 3.2.3.5.2 "housing choice" See 3.2.3.5.3 (old) "Outdoor Amenity Space" 3.2.5.6.3 See 3.2.3.5.3 (old) "Outdoor Amenity Space" See 3.2.3.5.3 (old) "Outdoor Amenity Space" See 3.2.3.5.3 (old) "Outdoor Amenity Space" 3.2.5.6.3 See 3.2.3.5.3 (old) "Outdoor Amenity Space" See 3.2.3.5.3 (old) "Outdoor Amenity Space" See 3.2.3.5.3 (old) "Outdoor Amenity Space" 3.2.5.6.3 See 3.2.3.5.3 (old) "Outdoor Amenity Space" See 3.2.3.5.3 (old) "Outdoor Amenity Space" See 3.2.3.5.3 (old) "Outdoor Amenity Space" </td <td></td> <td></td> <td>See 3.2.3 E.2 "bousing choice" and allow ontion</td> <td>residential buildings to have been converted into 2+ residential units, Newton Highland has many examples of this. There fore to promote the preservation of Newton's existing building stock</td>			See 3.2.3 E.2 "bousing choice" and allow ontion	residential buildings to have been converted into 2+ residential units, Newton Highland has many examples of this. There fore to promote the preservation of Newton's existing building stock
3.2.4.E.2 See 3.2.3.E.2 "housing choice" Conversion Multi-Unit Conversion. 3.2.4.E.3 (old) See 3.2.3.E.3 (old) "Outdoor Amenity Space" Allowance" Allowance" Allowance" 3.2.5.B See 3.2.3.B "Building Dimensional Standards" See 3.2.3.B "Building Dimensional Standards" See 3.2.3.B "Building Dimensional Standards" 3.2.5.C See 3.2.3.C "Fenestration" See 3.2.3.C "Fenestration" See 3.2.3.E.2 "housing choice" See 3.2.3.E.3 (old) "Outdoor Amenity Space" See 3.2.3.E.3 (old) "Outdoor A				
3.2.4.E.3 (old) See 3.2.3.E.3 (old) "Outdoor Amenity Space" See 3.2.3.E.3 (old) "Outdoor Amenity Space" 3.2.4.E.3 See 3.2.3.E.3 (new) "Building Component See 3.2.3.E.3 (new) "Building Component (new) Allowance" Allowance" Allowance" Allowance" See 3.2.3.E.3 (new) "Building Dimensional Standards" 3.2.5.B See 3.2.3.B "Building Dimensional Standards" See 3.2.3.B "Building Dimensional Standards" 3.2.5.C See 3.2.3.C "Fenestration" See 3.2.3.C. "Fenestration" See 3.2.3.C. "Fenestration" 3.2.5.L See 3.2.3.E.2 "housing choice" See 3.2.3.E.2 "housing choice" 3.2.5.L.3 See 3.2.3.E.3 (old) "Outdoor Amenity Space" See 3.2.3.E.2 "housing choice" 3.2.5.L.3 See 3.2.3.E.3 (old) "Outdoor Amenity Space" See 3.2.3.E.3 (old) "Outdoor Amenity Space" See 3.2.3.E.3 (old) "Outdoor Amenity Space" 3.2.5.L.3 See 3.2.3.E.3 (new) "Building Component See 3.2.3.E.3 (new) "Building Component See 3.2.3.E.3 (new) "Building Component (new) Allowance" Allowance" See 3.2.3.E.3 (new) "Building Component See 3.2.3.E.3 (new) "Building Component (new) Allowance" See 3.2.3.E.3 (new) "Building Component See 3.2.3.E.3 (new) "Building Componel of	3.2.4.F.2	See 3.2.3.E.2 "housing choice"	0 11	0 /1
(old) See 3.2.3.E.3 (old) "Outdoor Amenity Space" See 3.2.3.E.3 (old) "Outdoor Amenity Space" See 3.2.3.E.3 (new) "Building Component 3.2.4.E.3 See 3.2.3.E.3 (new) "Building Component See 3.2.3.E.3 (new) "Building Component See 3.2.3.E.3 (new) "Building Component Allowance" Allowance" Allowance" Allowance" 3.2.5.B See 3.2.3.E. B "Building Dimensional Standards" See 3.2.3.B. "Building Dimensional Standards" 3.2.5.C See 3.2.3.C "Fenestration" See 3.2.3.E. 2 "housing choice" See 3.2.3.E. 2 "housing choice" 3.2.5.E.3 See 3.2.3.E.3 (old) "Outdoor Amenity Space" See 3.2.3.E.3 (old) "Outdoor Amenity Space" See 3.2.3.E.3 (old) "Outdoor Amenity Space" 3.2.5.E.3 See 3.2.3.E.3 (old) "Outdoor Amenity Space" See 3.2.3.E.3 (old) "Outdoor Amenity Space" See 3.2.3.E.3 (old) "Outdoor Amenity Space" 3.2.5.E.3 See 3.2.3.E.3 (old) "Outdoor Amenity Space" See 3.2.3.E.3 (old) "Outdoor Amenity Space" See 3.2.3.E.3 (old) "Outdoor Amenity Space" See 3.2.3.E.3 (old) "Outdoor Amenity Space" See 3.2.3.E.3 (old) "Outdoor Amenity Space" See 3.2.3.E.3 (old) "Outdoor Amenity Space" See 3.2.3.E.3 (old) "Outdoor Amenity Space" See 3.2.3.E.3 (old) "Outdoor Amenity Space" See 3.2.3.E.3 (old) "Outdoor Amenity Space" (old) See 3.2.3.E.3 (new) "Building Component	3.2.4.E.3			
(new) Allowance" Allowance" 3.2.5.B See 3.2.3.B "Building Dimensional Standards" See 3.2.3.B "Building Dimensional Standards" 3.2.5.C See 3.2.3.C "Fenestration" See 3.2.3.C "Fenestration" 3.2.5.L See 3.2.3.E.2 "housing choice" See 3.2.3.E.2 "housing choice" 3.2.5.L See 3.2.3.E.2 "housing choice" See 3.2.3.E.2 "housing choice" 3.2.5.E.3 (old) See 3.2.3.E.3 (old) "Outdoor Amenity Space" See 3.2.3.E.3 (old) "Outdoor Amenity Space" 3.2.3.E.3 See 3.2.3.E.3 (old) "Outdoor Amenity Space" See 3.2.3.E.3 (old) "Outdoor Amenity Space" See 3.2.3.E.3 (old) "Outdoor Amenity Space" 3.2.3.E.3 See 3.2.3.E.3 (new) "Building Component (new) Allowance" Allowance" Allowance" Allowance" See 3.2.3.B. The original proposal of 3,500 was not based on existing single-story "ranch" style houses. 2,300 sf reflects the median footprint size of this house type in Newton. This will ensure that future development of this Building Type will be contextual since the standard is bases on existing conditions. The smaller footprint also promotes See 3.2.3.B "Building Dimensional Standards", and See 3.2.3.B "Building Dimensional Standards, and the City Council's goals on environmental		See 3.2.3.E.3 (old) "Outdoor Amenity Space"	See 3.2.3.E.3 (old) "Outdoor Amenity Space"	See 3.2.3.E.3 (old) "Outdoor Amenity Space"
3.2.5.B See 3.2.3.B "Building Dimensional Standards" See 3.2.3.C "Fenestration" See 3.2.3.C "Fenestration" 3.2.5.C See 3.2.3.C "Fenestration" See 3.2.3.C "Fenestration" See 3.2.3.C "Fenestration" 3.2.5.E.2 See 3.2.3.E.2 "housing choice" See 3.2.3.E.2 "housing choice" See 3.2.3.E.2 "housing choice" 3.2.5.E.3 (old) See 3.2.3.E.3 (old) "Outdoor Amenity Space" See 3.2.3.E.3 (old) "Outdoor Amenity Space" See 3.2.3.E.3 (old) "Outdoor Amenity Space" 3.2.3.E.3 See 3.2.3.E.3 (new) "Building Component See 3.2.3.E.3 (new) "Building Component (new) Allowance" See 3.2.3.E.3 (new) "Building Component Allowance" Allowance Allowance See 3.2.3.B. The original proposal of 3,500 was not based on existing single-story "ranch" style houses. 2,300 sf reflects the median footprint size of this house type in Newton. This will ensure that future development of this Building Type will be contextual since the standard is bases on existing conditions. The smaller footprint also promotes See 3.2.3.B. "Building Dimensional Standards", and See 3.2.3.B. "Building Dimensional Standards, and	3.2.4.E.3	See 3.2.3.E.3 (new) "Building Component	See 3.2.3.E.3 (new) "Building Component	See 3.2.3.E.3 (new) "Building Component
3.2.5.C See 3.2.3.C "Fenestration" See 3.2.3.C "Fenestration" 3.2.5.E.2 See 3.2.3.E.2 "housing choice" See 3.2.3.E.2 "housing choice" 3.2.5.E.3 (old) See 3.2.3.E.3 (old) "Outdoor Amenity Space" See 3.2.3.E.3 (old) "Outdoor Amenity Space" 3.2.3.E.3 See 3.2.3.E.3 (new) "Building Component (new) Allowance" See 3.2.3.E.3 (new) "Building Component Allowance" Allowance See 3.2.3.E.3 (new) "Building Component (new) See 3.2.3.E.3 (new) "Building Component Allowance" See 3.2.3.E.3 (new) "Building Component Allowance" See 3.2.3.E.3 See 3.2.3.E.3 (new) "Building Component (new) See 3.2.3.E.3 (new) "Building Component Allowance" See 3.2.3.E.3 (new) "Building Component Allowance" See 3.2.3.E.3 See 3.2.3.E.3 (new) "Building Component (new) See 3.2.3.E.3 (new) "Building Component Allowance" See 3.2.3.E.3 (new) "Building Component Allowance" See 3.2.3.B. See 3.2.3.E.3 (new) "Building Component (new) See 3.2.3.B. The original proposal of 3,500 was not based on existing single-story "ranch" style houses. 2,300 sf reflects the median footprint size of this house type in Newton. This will ensure that future development of this Building Type will be contextual since the standard is bases on existing conditions. The smaller footprint also promotes the City Council's goals on environmental	(new)	Allowance"	Allowance"	Allowance"
3.2.5.C See 3.2.3.C "Fenestration" See 3.2.3.C "Fenestration" 3.2.5.E.2 See 3.2.3.E.2 "housing choice" See 3.2.3.E.2 "housing choice" 3.2.5.E.3 (old) See 3.2.3.E.3 (old) "Outdoor Amenity Space" See 3.2.3.E.3 (old) "Outdoor Amenity Space" 3.2.3.E.3 See 3.2.3.E.3 (new) "Building Component (new) Allowance" See 3.2.3.E.3 (new) "Building Component Allowance" Allowance See 3.2.3.E.3 (new) "Building Component (new) See 3.2.3.E.3 (new) "Building Component Allowance" See 3.2.3.E.3 (new) "Building Component Allowance" See 3.2.3.E.3 See 3.2.3.E.3 (new) "Building Component (new) See 3.2.3.E.3 (new) "Building Component Allowance" See 3.2.3.E.3 (new) "Building Component Allowance" See 3.2.3.E.3 See 3.2.3.E.3 (new) "Building Component (new) See 3.2.3.E.3 (new) "Building Component Allowance" See 3.2.3.E.3 (new) "Building Component Allowance" See 3.2.3.B. See 3.2.3.E.3 (new) "Building Component (new) See 3.2.3.B. The original proposal of 3,500 was not based on existing single-story "ranch" style houses. 2,300 sf reflects the median footprint size of this house type in Newton. This will ensure that future development of this Building Type will be contextual since the standard is bases on existing conditions. The smaller footprint also promotes the City Council's goals on environmental				
3.2.5.E.2 See 3.2.3.E.2 "housing choice" See 3.2.3.E.2 "housing choice" 3.2.5.E.3 (old) See 3.2.3.E.3 (old) "Outdoor Amenity Space" See 3.2.3.E.3 (old) "Outdoor Amenity Space" 3.2.3.E.3 See 3.2.3.E.3 (new) "Building Component See 3.2.3.E.3 (new) "Building Component (new) "Building Component See 3.2.3.E.3 (new) "Building Component Allowance" Allowance Allowance See 3.2.3.E.3 (new) "Building Component Allowance" See 3.2.3.E.3 (new) "Building Component Allowance" See 3.2.3.E.3 See 3.2.3.E.3 (new) "Building Component Allowance" See 3.2.3.E.3 (new) "Building Component Allowance" See 3.2.3.E.3 (new) "Building Component Allowance" See 3.2.3.E.3 See 3.2.3.E.3 (new) "Building Component Allowance" See 3.2.3.E.3 (new) "Building Component Allowance" See 3.2.3.E.3 (new) "Building Component Allowance" See 3.2.3.E.3 See 3.2.3.E.3 (new) "Building Component Allowance" See 3.2.3.E.3 (new) "Building Component Allowance" See 3.2.3.E.3 (new) "Building Component Allowance" See 3.2.3.B See 3.2.3.E.3 (new) "Building Component Component Allowance" See 3.2.3.E.3 (new) "Building Component Allowance" See 3.2.3.E.3 (new) "Building Component Component Allowance" See 3.2.3.B See 3.2.3.B See 3.2.3.E.3 (new) "Building Component Component Allowance" See 3.2.3.E.3 (new) "Building Component Component Allowance" See 3.2.3.B	3.2.5.B	See 3.2.3.B "Building Dimensional Standards"	See 3.2.3.B "Building Dimensional Standards"	See 3.2.3.B "Building Dimensional Standards"
3.2.5.E.3 (old) See 3.2.3.E.3 (old) "Outdoor Amenity Space" See 3.2.3.E.3 (new) "Building Component Allowance" Allowance" See 3.2.3.E.3 (new) "Building Component Allowance" See 3.2.3.B. The original proposal of 3,500 was not based on existing single-story "ranch" style houses. 2,300 sf reflects the median footprint size of this house type in Newton. This will ensure that future development of this Building Type will be contextual since the standard is bases on existing conditions. The smaller footprint also promotes See 3.2.3.B. "Building Dimensional Standards", and See 3.2.3.B. "Building Dimensional Standards, and the City Council's goals on environmental				
(old) See 3.2.3.E.3 (old) "Outdoor Amenity Space" See 3.2.3.E.3 (old) "Outdoor Amenity Space" See 3.2.3.E.3 (old) "Outdoor Amenity Space" 3.2.3.E.3 See 3.2.3.E.3 (new) "Building Component (new) See 3.2.3.E.3 (new) "Building Component Allowance" See 3.2.3.E.3 (new) "Building Component Allowance" See 3.2.3.E.3 (new) "Building Component Allowance" See 3.2.3.E.3 See 3.2.3.E.3 (new) "Building Component Allowance" See 3.2.3.E.3 (new) "Building Component Allowance" See 3.2.3.E.3 (new) "Building Component Allowance" See 3.2.3.B. The original proposal of 3,500 was not based on existing single-story "ranch" style houses. 2,300 sf reflects the median footprint size of this house type in Newton. This will ensure that future development of this Building Type will be contextual since the standard is bases on existing conditions. The smaller footprint also promotes the City Council's goals on environmental		See 3.2.3.E.2 "housing choice"	See 3.2.3.E.2 "housing choice"	See 3.2.3.E.2 "housing choice"
3.2.3.E.3 See 3.2.3.E.3 (new) "Building Component (new) See 3.2.3.E.3 (new) "Building Component Allowance" See 3.2.3.E.3 (new) "Building Component Allowance" See 3.2.3.E.3 (new) "Building Component Allowance" See 3.2.3.E.3 (new) "Building Component Allowance" See 3.2.3.E.3 (new) "Building Component Allowance" See 3.2.3.E.3 (new) "Building Component Allowance" See 3.2.3.B. The original proposal of 3,500 was not based on existing single-story "ranch" style houses. 2,300 sf reflects the median footprint size of this house type in Newton. This will ensure that future development of this Building Type will be contextual since the standard is bases on existing conditions. The smaller footprint also promotes the City Council's goals on environmental				
(new) Allowance" Allowance Allowance See 3.2.3.B. The original proposal of 3,500 was not based on existing single-story "ranch" style houses. 2,300 sf reflects the median footprint size of this house type in Newton. This will ensure that future development of this Building Type will be contextual since the standard is bases on existing conditions. The smaller footprint also promotes the City Council's goals on environmental				
See 3.2.3.B. The original proposal of 3,500 was not based on existing single-story "ranch" style houses. 2,300 sf reflects the median footprint size of this house type in Newton. This will ensure that future development of this Building Type will be contextual since the standard is bases on existing conditions. The smaller footprint also promotes See 3.2.3.B "Building Dimensional Standards", and See 3.2.3.B "Building Dimensional Standards, and the City Council's goals on environmental				
based on existing single-story "ranch" style houses. 2,300 sf reflects the median footprint size of this house type in Newton. This will ensure that future development of this Building Type will be contextual since the standard is bases on existing conditions. The smaller footprint also promotes See 3.2.3.B "Building Dimensional Standards", and See 3.2.3.B "Building Dimensional Standards, and the City Council's goals on environmental	(new)	Allowance"	Allowance"	Allowance"
based on existing single-story "ranch" style houses. 2,300 sf reflects the median footprint size of this house type in Newton. This will ensure that future development of this Building Type will be contextual since the standard is bases on existing conditions. The smaller footprint also promotes See 3.2.3.B "Building Dimensional Standards", and See 3.2.3.B "Building Dimensional Standards, and the City Council's goals on environmental				
houses. 2,300 sf reflects the median footprint size of this house type in Newton. This will ensure that future development of this Building Type will be contextual since the standard is bases on existing conditions. The smaller footprint also promotes See 3.2.3.B "Building Dimensional Standards", and See 3.2.3.B "Building Dimensional Standards, and the City Council's goals on environmental				
of this house type in Newton. This will ensure that future development of this Building Type will be contextual since the standard is bases on existing conditions. The smaller footprint also promotes See 3.2.3.B "Building Dimensional Standards", and See 3.2.3.B "Building Dimensional Standards, and the City Council's goals on environmental				
future development of this Building Type will be contextual since the standard is bases on existing conditions. The smaller footprint also promotes See 3.2.3.B "Building Dimensional Standards", and See 3.2.3.B "Building Dimensional Standards, and the City Council's goals on environmental				
contextual since the standard is bases on existing conditions. The smaller footprint also promotes See 3.2.3.B "Building Dimensional Standards", and See 3.2.3.B "Building Dimensional Standards, and the City Council's goals on environmental				
conditions. The smaller footprint also promotes See 3.2.3.B "Building Dimensional Standards", and See 3.2.3.B "Building Dimensional Standards, and the City Council's goals on environmental				
See 3.2.3.B "Building Dimensional Standards", and See 3.2.3.B "Building Dimensional Standards, and the City Council's goals on environmental				C C
		See 3.2.3 B "Building Dimensional Standards" and	See 3.2.3 B "Building Dimensional Standards and	
	3.2.6.B	C	C	, .

Section	Previous Recommendation	Proposed Recommendation	Goal, Problem Addressed, or Reasoning
3.2.6.C	See 3.2.3.C "Fenestration"	See 3.2.3.C "Fenestration"	See 3.2.3.C "Fenestration"
3.2.6.E.2	See 3.2.4.E.2 "housing choice"	See 3.2.4.E.2 "housing choice"	See 3.2.4.E.2 "housing choice"
3.2.6.E.3			
(old)	See 3.2.3.E.3 (old) "Outdoor Amenity Space"	See 3.2.3.E.3 (old) "Outdoor Amenity Space"	See 3.2.3.E.3 (old) "Outdoor Amenity Space"
3.2.6.E.3	See 3.2.3.E.3 (new) "Building Component	See 3.2.3.E.3 (new) "Building Component	See 3.2.3.E.3 (new) "Building Component
(new)	Allowance"	Allowance"	Allowance"
3.2.7	Two-Unit Residence	Duplex	Building Type more accurately refers to form.
3.2.7.B	See 3.2.3.B "Building Dimensional Standards", and maximum footprint = 2,000 sf	See 3.2.3.B "Building Dimensional Standards", and maximum footprint = 1,800 sf (smaller footprint)	See 3.2.3.B. And the new maximum footprint more closely aligns with existing two-unit (Duplex) developments in Newton, and New England generally. It also, will promote smaller development, which will help to lower costs and help achieve certain goals around sustainability. Also, this differentiates between a Duplex and a Townhouse Section. A Townhouse Section is two- units (or more) side-by-side.
3.2.7.C	See 3.2.3.C "Fenestration"	See 3.2.3.C "Fenestration"	See 3.2.3.C "Fenestration"
3.2.7.E.2	State that a Two-Unit Residence must have 2 residential units	State that a Two-Unit Residence (now Duplex) must have 2 residential units, stacked one over the other	The requirement that a Duplex have the units stacked one over the other more closely aligns with the existing/historical built form of Duplex development in Newton, and New England generally.
3.2.7.E.3			
(old)	See 3.2.3.E.3 (old) "Outdoor Amenity Space"	See 3.2.3.E.3 (old) "Outdoor Amenity Space"	See 3.2.3.E.3 (old) "Outdoor Amenity Space"
3.2.7.E.3	See 3.2.3.E.3 (new) "Building Component	See 3.2.3.E.3 (new) "Building Component	See 3.2.3.E.3 (new) "Building Component
(new)	Allowance"	Allowance"	Allowance"
3.2.8	3-Unit Building	Triple Decker	Building Type more accurately refers to form.
3.2.8.B	See 3.2.3.B	See 3.2.3.B	See 3.2.3.B

Section	Previous Recommendation	Proposed Recommendation	Goal, Problem Addressed, or Reasoning
3.2.8.C	See 3.2.3.B, and maximum footprint proposed to be 1,600 sf	See 3.2.3.B, and maximum footprint proposed to be 1,800 sf	See 3.2.3.B. The slightly larger building footprint for the Triple Decker is recommended because it allows for the required two means of egress and staircases, while still allowing for the unit size to accommodate a 3 bedroom/2 bathroom apartment/condo. This footprint is derived from standard New England triple decker buildings since it is not a robust building form in Newton.
3.2.8.E.2	New item	Add language that states this building type must have 3 residential units and the units must be stacked one over the other.	Make clear that this building type must have 3 residential units. This addition is necessary after changing this from the originally proposed Apartment House building type from the Oct. 2018 draft.
3.2.8.E.3 (old)	See 3.2.3.E.3 (old) "Outdoor Amenity Space"	See 3.2.3.E.3 (old) "Outdoor Amenity Space"	See 3.2.3.E.3 (old) "Outdoor Amenity Space"
3.2.8.E.3 (new)	New item	Cap the amount of allowed Building Components that can increase Building Footprint beyond the allowable maximum to 10%	The cap of 10% allows enough flexibility for existing homes, and new construction, with large enough lots to add habitable space, but not so much that the resulting development overshadows existing development within the neighborhood. The Planning Department recommends 10% because this allows for controlled flexibility. Larger building types, with more units, have a lower percentage allowance because we want to encourage denser, smaller development, where these building types are allowed.
3.2.9.B	See 3.2.3.B "Building Dimensional Standards"	See 3.2.3.B "Building Dimensional Standards"	See 3.2.3.B "Building Dimensional Standards"

Section	Previous Recommendation	Proposed Recommendation	Goal, Problem Addressed, or Reasoning
3.2.9.C	See 3.2.3.C "Fenestration"	See 3.2.3.C "Fenestration"	See 3.2.3.C "Fenestration"
			Clarifying language to ensure Townhouse Sections are only allowed in a series. This also corresponds to the change in definition for Duplex. A duplex is a single structure with two-units stacked on over
		Add language that Townhouse Sections must have	
3.2.9.E.3	N/A	at least 2 sections within a series of townhouses	Townhouse sections.
3.2.9.E.4	1 Townhouse Section must be oriented to the street	2 Townhouse Sections must be oriented to the street	Requiring at least 2 Townhouse Sections to orient to the street means that new development will better relate to the street and ensure the buildings do not face away from the public realm. This is meant to address one of the issues frequently seen under the current ordinance with Single-Family Attached.
	See 3.2.8.E.3 (new) "Building Component	See 3.2.8.E.3 (new) "Building Component	See 3.2.8.E.3 (new) "Building Component
3.2.9.E.5	Allowance"	Allowance"	Allowance"
3.2.10	4-8 Unit Building	Small Apartment House	Building Type more accurately refers to form.

Section	Previous Recommendation	Proposed Recommendation	Goal, Problem Addressed, or Reasoning
3.2.10.В	See 3.2.3.B, and maximum proposed footprint of 2,500 sf	See 3.2.3.B, and maximum proposed footprint of 3,600 sf	See 3.2.3.B. The original proposal of 2,500 sf was not based on data of existing development in Newton. Since there are not many existing buildings that match this Building Type, the Planning Department recommends a footprint of 3,600 because it would allow for a form that is essentially two attached triple-decker buildings (mirrored). As discussed with the Triple Decker footprint, this would allow for the required egress and staircases and six sizeable units, or potentially eight slightly smaller units.
3.2.10.C	See 3.2.3.C	See 3.2.3.C	See 3.2.3.C
2 2 10 5 2	Remove Residential Unit Factor (RU) calculation because it no longer applies to the revised	Add language that states this building type must have between 4-8 residential units	Make clear that this building type must have 4-8 residential units. This addition is necessary after changing this from the originally proposed Small
3.2.10.E.2 3.2.10.E.4	building type. See 3.2.8.E.3 (new)	See 3.2.8.E.3 (new)	Apartment Building in the Oct. 2018 draft. See 3.2.8.E.3 (new)
3.2.10.E.4 3.2.11.B	See 3.2.3.B	See 3.2.3.B	See 3.2.3.B
3.2.11.D	See 3.2.3.C	See 3.2.3.C	See 3.2.3.C
_			

Section	Previous Recommendation	Proposed Recommendation	Goal, Problem Addressed, or Reasoning
			The Planning Department recommends this Building Type allow for office use on the upper floors because it is in line with these existing Building Types that exist in and near village centers. Given that this Building Type is only
			allowed in the N district, it makes sense to allow office uses that would be compatible with, and support these transition zones between residential neighborhoods and village centers. The
		Shop House upper stories must be residential use	offices uses allowed are much more limited then
3.2.11.E.3 3.2.11.E.6	Shop House upper stories must be residential use See 3.2.8.E.3 (new)	or office use See 3.2.8.E.3 (new)	those in village centers. See 3.2.8.E.3 (new)
3.2.12.C	See 3.2.3.C, and propose ground story fenestration to be 50% minimum	See 3.2.3.C, and propose ground story fenestration to be 30%	See 3.2.3.C. The Planning Department recommends a less restrictive number to allow for the appropriate amount of flexibility in potential ground floor uses, which can include a mixture of retail/office, and accessible residential units that may be burdened by the greater fenestration requirement.
3.2.13	N/A	Remove the Small Shop building type	Though this is a building form the currently exists in Newton, it is not a building form that help achieve the City's goals. A one-story retail space is not an efficient building form. Per the goals of increasing housing opportunity, and strengthening the local economy it would be a better outcome for these existing building forms to add on a second story above with residential or office.

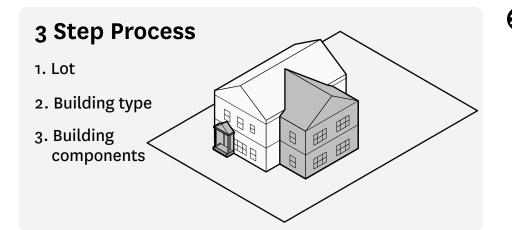
Section	Previous Recommendation	Proposed Recommendation	Goal, Problem Addressed, or Reasoning Since a Civic Building may be only occupied by
			Dover protected uses do not need a set building
3.2.14	N/A	Remove the Civic Building building type	type because they have State Rules that supersede the local zoning ordinance.
5.2.11			
			This table adds clarity and makes it more user
		Add a table that clearly defines what building	friendly. In addition, not all building components
		components are permitted, not permitted, and	are appropriate for all building types, which was
3.3.1	New item	permitted by Special Permit for each building type	not specified in the previous draft.
			Dreviews title involves that these building
			Previous title implies that these building component regulations only apply along the front
			elevation of the building. The new title more
			generally applies to building components
			anywhere on the building. This is important
			especially for denser areas Newton, where
	Original heading, "Architectural Components on		regulating these components in side yards (for
3.3.2	the Front Elevation"	Proposed heading, "Architectural Components"	example) is necessary as well.
3.3.2.C	Front Porch	Porch	Clearer language
			Explicitly allow for greater levels of accessibility to
3.3.2.C.3.a	Stairs may encroach	Stairs or ramp may encroach	better serve Newton residents
3.3.2.D	Projecting Front Entry	Projecting Entry	Clearer language
			Evolution allow for groater levels of accessibility to
3.3.2.C.D.a	Uncovered stairs	Uncovered stairs or ramp may encroach	Explicitly allow for greater levels of accessibility to better serve Newton residents
5.5.2.C.D.d	Uncovered stairs	oncovered stars of ramp may encloach	
		Propose to remove the Turret building component	
3.3.2.E	Turret building component	and incorporate into the Bay building component	

Section	Previous Recommendation	Proposed Recommendation	Goal, Problem Addressed, or Reasoning
			Allow for controlled flexibility, and an easier path,
			for existing buildings to evolve and change as
			homeowner needs change. Encourage articulated
			development where the building mass is broken
3.3.2.F	New item	Add a Side Wing building component	up so it does not feel overly large or "boxy".
3.3.2.G	New item	Add a Rear Addition building component	See 3.3.2.F "building components"
			Previous text (Article 2) defined Roof Types by
		Add minimum slope to reflect the revised, more	styles that implied design. The new recommended
		simplified, definition of Roof Type to 0 stories, 0.5	definition is a simplified diagram that draws from
3.3.3.A.3.a	•	stories, and 1 story.	the current zoning definition of half-stories.
3.3.3.B.3.a	See 3.3.3.A.3.a "accessibility"	See 3.3.3.A.3.a "accessibility"	See 3.3.3.A.3.a "accessibility"
			Current Code only has a minimum front setback.
			The proposed code has a minimum and maximum,
			which sets a contextual range based on the
			existing conditions in Newton. This range is a
			simpler, and more flexible, regulation then
	Contextual Front Setback set as the rule for new		requiring new development to exactly match the
3.4.1.A	construction	Remove Contextual Front Setback regulation	neighboring structures.
			All of Sec. 3.4.2 was updated and presented to
			ZAP on May 19, 2020. The changes reflected in
		Can latest draft Can 2.4.2. Course Design	this latest draft focus on formatting, clarification,
2.4.2	See May 19, 2020 ZAP memo on Garage Design	See latest draft, Sec. 3.4.2 - Garage Design	and other minor issues to fully achieve the goals
3.4.2	Standards	Standards	set out by the City Council for garages.

Section	Previous Recommendation	Proposed Recommendation	Goal, Problem Addressed, or Reasoning
3.5.2.A	Only building types that allow Multi-Unit Conversion are House A and Civic Building	Allow Multi-Unit Conversion in House (A, B, C, D) and Civic Building	Throughout Newton there are many examples of building types, beyond just House A, that have already been converted into multiple units. Allowing these additional building types to develop as Multi-Unit Conversion encourages the maintained used of existing housing (i.e. reduce tear downs) and allows for the increasing of diverse housing opportunities throughout Newton.
3.5.2.B	New item	Explicitly state that the only alterations to the exterior of a building utilizing Multi-Unit Conversion are limited to building components and those necessary to comply with health, building, and fire codes	Limit the ability to manipulate the Multi-Unit Conversion regulation and ensure the existing building is maintained to the greatest extent possible.
3.5.2.D	All Multi-Unit Conversion development requires a special permit	Propose a threshold for some Multi-Unit Conversion projects (6-units or less) to be by right, while requiring larger project (7-units or more) to be by special permit	Simplify and streamline the permitting review process. The zoning should allow and facilitate what Newton wants (increasing diverse housing opportunities, encouraging development that respects and responds to the neighborhood)
3.5.3.B.1	New item	Add Courtyard Cluster standards for R4	Increase diverse housing opportunity in a way that is scaled to fit within the neighborhoods these development occur in. As a new district, the previous draft did not set standards for R4.
3.5.3.B.2 3.6.2	See 3.5.3.B.1 "Courtyard Cluster in R4" New item	See 3.5.3.B.1 "Courtyard Cluster in R4" Add section to Use Table for R4	See 3.5.3.B.1 "Courtyard Cluster in R4" As a new district, the previous draft did not set uses for R4.

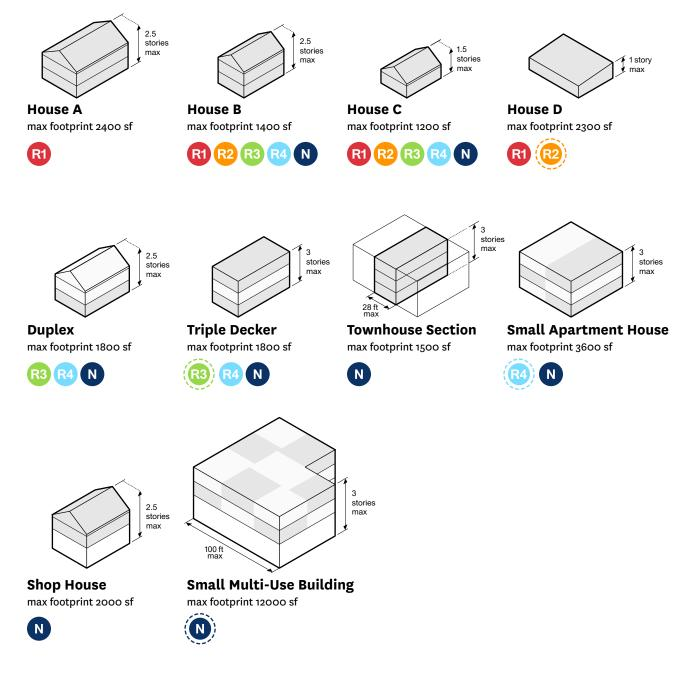
Section	Previous Recommendation	Proposed Recommendation	Goal, Problem Addressed, or Reasoning
3.7.1.A.5	Allow for on-street parking to count towards minimum parking requirements for all uses within the Residential Districts	Allow for on-street parking to count towards minimum parking requirements only for non- residential uses within the Residence Districts	Allowing on-street parking to count for residential uses does not make sense with the current winter overnight parking rules.
3.7.1.E	See May 19, 2020 ZAP memo on Garage Design Standards	See latest draft, Sec. 3.7.1.E - Driveway Access	All of Sec. 3.7.1.E was updated and presented to ZAP on May 19, 2020. The changes reflected in this latest draft focus on formatting, clarification, and other minor issues to fully achieve the goals set out by the City Council for driveways.

Guide to Residence Zoning in Newton



What building types are allowed in the district?

Check the colored dots below each building type to see the districts in which it is allowed. Dots with a dashed line around them indicate that the building type is only allowed by special permit. Building types define the form of buildings allowed. Here they are drawn to their maximum footprint and height. For more information, see Section 3.2.



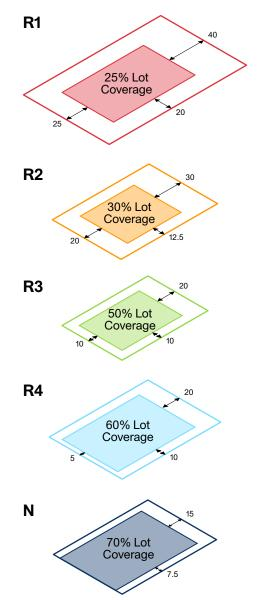
Are alternate lot or building configurations allowed?

Multi-Building Assemblage* Multi-Unit Conversion* Courtyard Cluster **Rear Lots**

* Depending on the scale of the project, Multi-Unit Conversions and Multi-Building Assemblages, may be permitted by-right. ⁺ Multi-Unit Conversions are only allowed within certain Building Types. See Section 3.5.2.

• What district is the lot in?

Each district has rules for how far buildings must be set back from lot lines, and for maximum lot coverage. For additional rules see Section 3.1.



#88-20

Attachment C

3 Which building components are allowed with my building type?

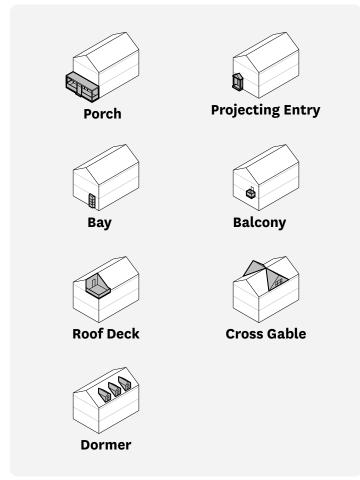
Extra habitable space can be added to buildings through the use of building components. Building components can increase the total building footprint beyond the maximum. For House A to Duplex, up to 25% of the maximum footprint can be added. The percentage drops to 10% for the Triple Decker to Shop House. Certain building components do not count toward the building footprint. See Section 3.3.2 and 3.3.3 for details on each building component, including which building type it can be added to, how far it can encroach into setbacks, and its allowable dimensions.

Count toward Building Footprint. Special Permit required for Triple Deckers to Small Multi-Use Buildings





Do not count toward Building Footprint.





Ruthanne Fuller

Mayor


City of Newton, Massachusetts

Office of the Mayor

#323-20

Telephone (617) 796-1100 Fax (617) 796-1113 TDD/TTY (617) 796-1089 Email rfuller@newtonma.gov

Honorable City Council Newton City Hall 1000 Commonwealth Avenue Newton, MA 02459



To the Honorable City Councilors:

I am pleased to reappoint Jeffrey Zabel of 54 Oak Avenue, West Newton as a full member of the Conservation Commission. His term of office shall expire on May 31, 2023 and his appointment is subject to your confirmation.

Thank you for your attention to this matter.

Warmly, - Fuller

Ruthanne Fuller Mayor

Newton, MA Boards & Commissions

Application Form

Profile				
Jeffrey		Zabel		
First Name	Middle Initial	Last Name		
Email Address				
54 Oak Avenue				
Home Address			Suite or Apt	
West Newton			MA	02465
City			State	Postal Code
What Ward do you live in?				
☑ Ward 3				
	·			
Primary Phone	Alternate Phone			
initially i hone	Alternate i none			
Tufts University	Professor	of Economics		
Employer	Job Title			
			· · · · · · · · · · · · · · · · · · ·	· · · · · · · · · · · · · · · · · · ·
Which Boards would you like	to apply for			
Conservation Commission: Submi	tted			
Farm Commission: Submitted				

Please tell us about yourself and why you want to serve.

Why are you interested in serving on a board or commission?

I have been serving on both the Conservation Commission and the Farm Commission and would be happy to continue serving on both. My initial interest in the Conservation Commission comes from my general interest in environmental issues and my economic research on the environment and town-level land use restrictions

jzabel_cv_0420.pdf

Upload a Resume

Jeffrey E. Zabel CURRICULUM VITAE

Current Affiliation:

Fields of Research:

Teaching Experience:

Education:

Employment History:

2010 – present 2014, Spring 2013, Fall


2010 – 2013, 2015-2016 Fall 2008 – Spring 2009 Fall 2005 – Spring 2006 1996-2010 1989-1996 1993-1994 1988-1989

1987-1988

Administrative Positions:

2018 – present 2015 – present

Fall 2016 – Spring 2017 Fall 2010 – Spring 2013 Fall 2001 – Spring 2005 Fall 1992 – Spring 1993 Professor of Economics Department of Economics Tufts University <u>Medford, MA 02155</u>



Urban/Real Estate Economics, Environmental Economics, Economics of Education,

Graduate and Undergraduate Statistics and Econometrics, Undergraduate Environmental Economics and Labor Economics

Ph.D. in Economics, 1987, University of California, San Diego B.A. in Mathematics, 1979, Swarthmore College

Professor of Economics, Tufts University, Medford, MA Visiting Professor, Economics Department, Harvard University Associate of the Department, Economics Department, Harvard University

Director, Graduate Program in Economics, Tufts University Visiting Scholar, New England Public Policy Center Visiting Scholar, Center for Real Estate, MIT, Cambridge, MA Associate Professor of Economics, Tufts University, Medford, MA Assistant Professor of Economics, Tufts University, Medford, MA ASA Research Fellow, U.S. Bureau of the Census Assistant Professor of Economics, Tulane University, New Orleans, LA Visiting Assistant Professor of Economics, Tulane University, New Orleans, LA

Co-Director, Masters Program in Data Analytics, Tufts University Co-Director, PhD Program in Human Developmental Economics, Tufts University Director of Graduate Program, Tufts University

#323-20

Jeffrey E. Zabel -**Publications in Refereed Journals:**

"Estimating Fixed and Random Effects Models with Selectivity," **Economics Letters** 40 (1992) 269-272.

"A Comparison of Non-Nested Tests for Misspecified Models Using the Method of Approximate Slopes," **Journal of Econometrics** 57 (1993) 205-232.

"The Relationship Between Hours of Work and Labor Force Participation in Four Models of Labor Supply Behavior," **Journal of Labor Economics**, 11 (1993) 387-416.

"House Price Differentials in U.S. Cities: Household and Neighborhood Racial Effects," with Katherine A. Kiel, **Journal of Housing Economics** 5 (1996) 143-165.

"Evaluating the Usefulness of the American Housing Survey for Creating House Price Indices," with Katherine A. Kiel, **Journal of Real Estate Finance and Economics** 14 (1997) 189-202.

"Estimating Wage Elasticities for Life-Cycle Models of Labor Supply Behavior," Labour Economics 4 (1997) 223-244.

"An Analysis of Attrition in the PSID and SIPP with an Application to a Model of Labor Market Behavior," **Journal of Human Resources** 33 (Spring 1998) 479-506.

"The Accuracy of Owner Provided House Values: The 1978-1991 American Housing Survey," with Katherine A. Kiel, **Real Estate Economics, the Journal of the American Real Estate and Urban Economics Association**, 27 (1999) 263-298.

"Controlling for Quality in House Price Indices," Journal of Real Estate Finance and Economics 19 (1999) 223-241.

"Estimating the Demand for Air Quality in Four United States Cities," with Katherine A. Kiel, Land Economics, 76 (2000) 174-193.

"The Economic Benefits from Cleaning Up Superfund Sites: The Case of Woburn Massachusetts," with Katherine A. Kiel, **Journal of Real Estate Finance and Economics** 22 (2001) 163-183.

"The Impact of School Characteristics on House Prices: Chicago 1987-1991," with Thomas A. Downes, **Journal of Urban Economics** 22 (2002) 1-25.

"Neighborhood Effects and Housing Demand," with Yannis Ioannides, Journal of Applied Econometrics, 18 (2003) 563-58

Page 2

Jeffrey E. Zabel **Publications in Refereed Journals: Continued:**

"The Demand for Housing Services," Journal of Housing Economics, 13 (2004) 16-35.

"The Effects of Critical Habitat Designation on Housing Supply: An Analysis of California Housing Construction Activity," with Robert Paterson, **Journal of Regional Science**, 46 (2006): 67-95.

"Interactions, Neighborhood Selection, and Housing Demand," with Yannis Ioannides, **Journal of Urban Economics**, 63 (2008): 229-252.

"The Employment Impacts of Active Labour Market Policy: The Case of SSP Plus," with Saul Schwartz, **Canadian Public Policy**, 34(2008): 321-344.

"The Impact of Peer Effects on Student Outcomes in New York City Public Schools," **Education Finance and Policy**. 3(2008): 197-249.

"Location, Location, Location: The 3L Approach to House Price Determination," with Katherine A. Kiel, Journal of Housing Economics, 17(2008): 175-190.

"Amenity-Based Housing Affordability Indexes," with Lynn Fisher and Henry Pollakowski, **Real Estate Economics**, 37(2009): 705-746.

"It's Not Just Span: Size, Spending and Grade Span in K-8 School Organization," with Ross Rubenstein, Amy Ellen Schwartz, and Leanna Stiefel, **Education Finance and Policy**, 4(2009): 60-88.

"The Impact of the Self-Sufficiency Project on the Employment Behaviour of Former Welfare Recipients." with Saul Schwartz and Stephen Donald, **Canadian Journal of Economics**, 43(2010): 882-918.

"Property Tax Limitations and Local Fiscal Conditions: The Impact of Proposition 2¹/₂ in Massachusetts," with Bruce Wallin, **Regional Science and Urban Economics**, 41(2011): 382-393

"The Impact of Minimum Lot Size Regulations on House Prices in Eastern Massachusetts, with Maurice Dalton, **Regional Science and Urban Economics**, 41(2011): 471-483.

"The Path Not Taken: How does School Organization Affect 8th Grade Achievement?" with Amy Ellen Schwartz, Leanna Stiefel, and Ross Rubenstein, Wagner School of Public Policy, New York University, **Educational Evaluation and Policy Analysis** 33(2011): 293-317.

Page 4

Publications in Refereed Journals: Continued:

"The Role of the Housing Market in the Migration Response to Employment Shocks," **Journal** of Urban Economics 72 (2012): 267–284.

"A Hedonic Analysis of the Impact of LUST Sites on House Prices in Fredrick, Baltimore, and Baltimore City Counties," with Dennis Guignet, **Resource and Energy Economics** 34 (2012): 549–564.

"An Analysis of the Impact of SSP on Wages," with Saul Schwartz and Stephen Donald, **Empirical Economics**, 44 (2013): 231-259.

"What Can We Learn From Hedonic Models When Housing Markets are Dominated by Foreclosures?" (2013) with N. Edward Coulson. **Annual Review of Resource Economics**, **Volume 5.**

"Unintended Consequences: The Impact of Proposition 2½ Overrides on School Segregation in Massachusetts," **Education Finance and Policy** 9(4) (2014): 481-514.

"The Hedonic Model and the Housing Cycle," **Regional Science and Urban Economics** 54 (2015): 74-86.

"Is Neighborhood Destiny? Exploring the Link between Neighborhood Mobility and Student Outcomes," with Amy Ellen Schwartz, Leanna Stiefel, and Sarah Cordes Wagner School, NYU, **Urban Studies** 53(2) (2016): 400-417.

"A Dynamic Model of the Housing Market: The Role of Vacancies," Journal of Real Estate Finance and Economics 53(3) (2016): 368–391

"Valuing Nuclear Energy Risks: Evidence from Fukushima Crisis and U.S Housing Prices," with Shinsuke Tanaka. 2018. Journal of Environmental Economics and Management 88: 211-224.

"Local House Price Diffusion," with Jeffrey P. Cohen. Forthcoming in **Real Estate Economics.** Available online at DOI: 10.1111/1540-6229.12241

"Time-Geographically Weighted Regressions and Residential Property Value Assessment," with Jeffrey P. Cohen and Cletus C. Coughlin, forthcoming in the **Journal of Real Estate Finance and Economics.**

"Homeownership and Wealth Accumulation for Low-Income Households," with Allison Wainer. 2017. Forthcoming in the **Journal of Housing Economics**.

Page 5

Publications in Conference Volumes/Non-Refereed Periodicals/Other:

"Using United States Census Data to Estimate the Demand for Air Quality," with Katherine A. Kiel. **1995 Annual Research Conference Proceedings, Bureau of the Census,** 1995.

"Compensation Estimates for Homeowners for Environmental Disamenities," with Katherine A. Kiel, **1996 Proceedings of the Eighty-Ninth Annual Conference on Taxation, National Tax Association.**

"Brownfields Cleanup? Or, Brownfields Redevelopment?" **Regions, Newsletter of the National Association of Regional Councils**, Winter 2004, 14-15.

"School Efficiency and Student Subgroups: Is a Good School Good for Everyone?" with Dae Yeop Kim, Leanna Stiefel, and Amy Schwartz, **Peabody Journal of Education**, 81(2006) 4: 95-117.

"The Impact of Imperfect Information on the Transactions of Contaminated Properties," National Center for Environmental Economics (EPA) Handbook on Benefits, Costs, and Impacts of Land Use, December 2006.

"Incomplete Grade: Massachusetts Education Reform at 15," with Thomas Downes and Dana Ansel, The Massachusetts Institute for a New Commonwealth, May 2009.

"Valuation in a Bubble: Hedonic Modeling Pre- and Post-Housing Market Collapse," with Kevin Boyle, Lynne Lewis, and Jaren Pope, **Association of Environmental and Resource Economists Newsletter** 32(2): 24-31. November 2012

"Introduction: Endogenous amenities and cities," with Daniel Broxterman, Edward Coulson, Keith Ihlanfeldt, and Mariya Letdin, **Journal of Regional Science** 59(3): 361-364. 2019.

Books/Edited Volumes:

"The Good, the Bad, and the Ugly: Measuring School Efficiency Using School Production Functions," with Amy Schwartz, in **Measuring School Performance and Efficiency: Implications for Practice and Research, 2005 Yearbook of the American Education Finance Association** Editors: Leanna Stiefel, Amy Ellen Schwartz, Ross Rubenstein and Jeffrey Zabel

Measuring School Performance and Efficiency: Implications for Practice and Research, 2005 Yearbook of the American Education Finance Association Editors: Leanna Stiefel, Amy Ellen Schwartz, Ross Rubenstein and Jeffrey Zabel with Editors Introductory Chapter "Measuring School Efficiency: What Have We Learned?" Eye on Education

"Using Hedonic Models to Measure Racial Discrimination and Prejudice in the U.S. Housing Market," in **Hedonic Methods in Housing Markets – Assessing Environmental Amenities and Segregation**, Springer.

"United States Housing Policy," with Ed Olsen, Handbook of Regional and Urban Economics, Volume 5.

"Housing and Labor Market Vacancies and Beveridge Curves: Theoretical Framework and Illustrative Statistics," with Yannis Ioannides, Forthcoming in: Ioannides, Yannis M., Ed. **Recent Developments in the Economics of Housing**. Edward Elgar. 2019.

Research Papers:

"The Impact of School Finance Reform on Residential Income Inequality and Racial and Ethnic Segregation in the U.S.," with Peter Zuckerman. 2018

"Housing and Labor Market Vacancies," 2017, with Yannis Ioannides.

Jeffrey E. Zabel Work in Progress:

"Wealth Accumulation and Mortgage Distress for Low-Income Homeowners," to be presented at Symposium on Housing Tenure and Financial Security, Joint Center for Housing Studies, Harvard University, March 21, 2019.

"Educational Equality in Massachusetts: School Finance Reform and Tax and Expenditure Limitations," with Jaeho Kim and Thomas Downes. TO be presented at the Association for Education Finance and Policy 44th Annual Conference, Kansas City MO, March 23, 2019.

"Housing and Labor Market Spillovers," with Guangbin Hong. Presented at Urban Economics Workshop, Department of Urban and MIT, May 7, 2019, American Real Estate and Urban Economics Association National Conference, Washington DC, May 31, 2019, and the Asian Real Estate Society Meetings, Shenzhen China, May 7, 2019

"School Choice and Transportation Decisions," with Amy Ellen Schwartz and Samantha Trajkovski, Syracuse University. 2019. Presented at the Urban economics Association Annual Meetings, Philadelphia PA, October

"The Impact of School Finance Reform on Residential Income Inequality and Racial and Ethnic Segregation in the U.S.," with Peter Zuckerman, Analysis Group. 2018. Presented at the American Political Science Association Annual Meetings, Boston Massachusetts, September 1, 2018.

"Housing and Labor Market Vacancies," with Yannis Ioannides, Tufts University. 2017. Presented at numerous conferences.

Page 8

Grants Received:

"The Geography of Worker Adaptation: Industry, Skills, Mobility, and Housing Costs." With Keren Horn, University of Massachusetts Boston and Henry Pollakowski, Harvard School of Design. June 2019-May 2021, \$150,000 awarded

"Buildings Risk Assessment," Department of Buildings, New York City. With Justin Hollander, Tufts University (PI), Julius Chang, Columbia University, and Rima Taher, New Jersey Institute of Technology (NJIT), October 2017 – October 2018, \$120,000 awarded.

"Prospects for Using Class Size Reform to Boost Student Performance in Massachusetts" Bid number: BD-17-1026-DOE02-DOE01-12717, Massachusetts Department of Elementary and Secondary Education. With Amy Schwartz, Syracuse University. May 2017 – August 2017. \$30,000 awarded.

"A Disequilibrium Model of the Housing Market: The Role of Vacancies and Foreclosures." CoreLogic Academic Research Council Grant. Provides free access to county-level data on measures of foreclosures and other market conditions. May 2013.

"A Disequilibrium Hedonic Property Value Model." CoreLogic Academic Research Council Grant. Provides free access to housing transaction level data for 5 counties in the Greater Boston Area for 1995-2012. May 2013.

"Massachusetts Proposition 2½ Overrides as Voluntary Taxes: Do Residents Get What They Want or Do They Only Get What They Need?, Lincoln Institute for Land Policy, January 2013 – December 2013, \$30,000 awarded.

"The Demand for Citizenship," with Robert Paterson, Industrial Economics. Submitted in response to RFQ HSHQDC-10-Q-00375 to the U.S. Department of Homeland Security, Office of Procurement Operations, September 2010 – August 2011, \$175,000 awarded.

"Estimating the Social Benefits of Cleanup Activities by EPA's Underground Storage Tank Program: Two Approaches," with Anna Alberini, University of Maryland, Cynthia Morrison and Robert Paterson, Industrial Economics Inc. Submitted to the Environmental Protection Agency, January 2008 – August 2010, \$170,000 awarded.

"How Should We Organize Primary Schooling? Grade Span, School Size and Student Academic Performance," U.S. Department of Education, (with Amy Schwartz and Leanna Stiefel, New York University, and Ross Rubenstein, Syracuse University), \$487,910 grant awarded, August 2004 – May 2006, R305E040096.

"Stormwater Management in Somerville Massachusetts," City of Somerville, MA through a grant from the EPA, \$16,984 grant awarded, January 2004 – August 2004.

Grants Received (continued):

"An Economic Analysis of Brownfields in Massachusetts," Tufts University Faculty Research Fund Award, \$4,800 grant awarded, March 2003.

"Student Projects to Evaluate Brownfields Sites in Somerville, MA," UCCPS Education for Active Citizenship Grant, Tufts University, \$2000 grant awarded, June 2001.

"Measuring and Accounting for Performance in the US K-12 Public Schools," U.S. Department of Education, (with Amy Schwartz and Leanna Stiefel, New York University, and Ross Rubenstein, Syracuse University), \$658,096 grant awarded, June 2001 – May 2004, R305T010115.

"Calculating the Economic Benefits from Cleaning Up Superfund Sites: the Case of Woburn Massachusetts - Extensions," Faculty Research Fund Award, Tufts University, \$5,000 grant awarded, March 2000.

"Climate Change Course Development Proposal for Economics 30 - Environmental Economics," Tufts Institute for the Environment, \$5,080 grant awarded, May 1999.

"An Analysis of Individual Perceptions of Air Quality," Faculty Research Fund Award, Tufts University. 1997-1999. \$3,592 grant awarded.

Contracts Awarded:

"Between Home and School: The School Bus and Student Outcomes," Ay Schwartz, Syracuse PI, Spring 2018 – Summer 2018, \$5,000.

"A Proposed Feasibility Study for Analyzing the Benefits of Say Yes Buffalo," Say Yes to Education, fall 2017, \$12,000 awarded.

"The Impact of the 1993 Massachusetts Education Reform Act," MassINC, with Thomas Downes, \$30,000 awarded, summer 2007 – April 2009.

"Research papers to Support Development of NCEE's Handbook on Benefits, Costs, and Impacts of Land Use," EPA Contract 66-W-02-045; Task Order 58, with Industrial Economics, Inc and Resources for the Future. \$12,000 awarded, 2006.

"Economic Impact of Critical Habitat Designation Under the Endangered Species Act: Model and Case Study Research Project," National Association of Homebuilders, September 2005, \$49,020.70 awarded.

Jeffrey E. Zabel Contracts Awarded Continued:

"An Analysis of the Impact of SSP on Employment With a Focus on Wages," response to RPF: The Self-Sufficiency Project, SRDC, Canada. With Saul Schwartz and Stephen Donald. Contract awarded, December 2003: \$15,000.

"An Analysis of SSP PLUS on unemployment spells and employment spells," response to RPF: The Self-Sufficiency Project, SRDC, Canada. With Saul Schwartz and Stephen Donald. Contract awarded, December 2003: \$15,000.

Invited Seminars and Conferences (last three years):

- Urban Economics Association, Annual Conference, Philadelphia, October 12–13, 2019 (presenter and discussant)
- Asian Real Estate Society Meetings, Shenzhen China, May 5-7, 2019 (presenter and discussant)
- American Real Estate and Urban Economics Association National Conference, Washington DC May 30 - May 31, 2019 (presenter)
- Mini Urban Economics and Policy Workshop (II), Department of Urban Studies and Planning, Center for Real Estate, and China Future City Lab MIT, May 7, 2019 (presenter)
- Symposium on Housing Tenure and Financial Security, Joint Center for Housing Studies, Harvard University, March 21-22, 2019 (presenter)
- Greater Boston Urban and Real Estate Economics Seminar, Federal Reserve Bank of Boston, October 26, 2018 (organizer)
- Urban Economics Association, Annual Conference, New York NY, October 12–13, 2018 (presenter and discussant)
- American Political Science Association Annual Meetings, Boston Massachusetts, September 1, 2018 (presenter and discussant)
- Urban Economics and Public Finance Conference, Lincoln Institute for Land Policy, Cambridge, MA, May 4-5, 2018 (participant)
- Endogenous Amenities and Cities, Florida State University, April 26-April 28, Organizer and discussant
- Greater Boston Urban and Real Estate Economics Seminar, Federal Reserve Bank of Boston, April 13, 2018 (organizer)
- Urban Economics Association, Annual Conference, Vancouver BC, November 9–11, 2017 (presenter and discussant)
- Greater Boston Urban and Real Estate Economics Seminar, Federal Reserve Bank of Boston, October 27, 2017 (organizer)
- Urban Economics and Public Finance Conference, Lincoln Institute for Land Policy, Cambridge, MA, May 5-6, 2017 (discussant)

Page 11

- Greater Boston Urban and Real Estate Economics Seminar, Federal Reserve Bank of Boston, April 14, 2017 (organizer)
- 2017 FSU-UF Critical Issues In Real Estate Symposium, Florida State University, March 30-April 1 2017 (discussant)
- Seminar in Environmental Economics and Policy, Kennedy School of Government, Harvard University, February 25, 2017 (presenter)

Awards and Fellowships:

- Teacher of the Year Award, Tufts Undergraduate Economics Program, 2016
- Teacher of the Year Award, Tufts Graduate Economics Program, 2016
- Asian Real Estate Society, RICS Foundation Best Paper Award, July 2006.
- Faculty Research Fellowship, Tufts University, 2005.
- Housing and Urban Development (HUD)/AREUEA Best Paper in Housing and Urban Development, 2001 Annual AREUEA Conference, New Orleans, LA.
- American Statistical Association Research Fellowship, 1993-1994.
- Mellon Research Fellowship, Tufts University, 1993.

Editorial/Board Member Affiliations:

- Co-Editor, Journal of Housing Economics, 2019 present.
- Editorial Board, Journal of Housing Economics, 2008 2019.
- Associate Editor, Regional Science and Urban Economics, 2007 present.
- Editorial Board, Real Estate Economics, 2009 present
- Board Member of the Boston Research Data Center (BRDC). The BRDC is a research branch of the Census Bureau, 2001 Present.

External Reviewer:

- Clark University, Economics Department, Ph.D. Program, January 2004.
- UCLA, Economics Department, Masters' Program, March 2014.
- George Washington University, Economics Department, December 2018.

Professional Affiliations:

- Fellow, Weimer School of Advanced Studies in Real Estate and Land Economics, 2014 present
- Research Affiliate, Institute for Education and Social Policy, New York University, 2008 present.
- Research Affiliate, Center for Real Estate, MIT, Cambridge, MA, June 2006 June 2008.

Jeffrey E. Zabel Seminar Organizer:

Page 12

Co-organizer (with Paul Willen) of the Greater Boston Urban and Real Estate Economics Seminar held at the Federal Reserve Bank of Boston (see https://sites.google.com/site/gburees/)

Member: American Economic Association, American Real Estate and Urban Economics Association, Urban Economics Association.

Consulting Work:

Industrial Economics, Inc, January 2004 - present.

Referee for: Numerous journals, government agencies, and foundations



Ruthanne Fuller

Mayor


City of Newton, Massachusetts

Office of the Mayor

#324-20

Telephone (617) 796-1100 Fax (617) 796-1113 TDD/TTY (617) 796-1089 Email rfuller@newtonma.gov

Honorable City Council Newton City Hall 1000 Commonwealth Avenue Newton, MA 02459



To the Honorable City Councilors:

I am pleased to reappoint Susan Lunin of 22 Shaw Street, Newton as a full member of the Conservation Commission. Her term of office shall expire on May 31, 2023 and her appointment is subject to your confirmation.

Thank you for your attention to this matter.

Warmly, Fuller

Ruthanne Fuller Mayor

#324-20 Submit Date: Feb 10, 2020

Newton, MA Boards & Commissions

Application Form

.

.

Profile			
D	l under		
Susan First Name	Lunin Middle Initial Last Name		
Irst Name			
mail Address			
22 Shaw Street			
Home Address		Suite or Apt	
			00105
Newton		MA	02465 Postal Code
Dity		State	Postal Code
What Ward do you live in	?		
Ward 3			
Primary Phone	Alternate Phone		
Retired	Middle School Teacher / Science		
mployer	Job Title		
Which Boards would you	like to apply for?		
Conservation Commission: A	Appointed		
• •	··· · · · · · · · · · · · · · · · · ·		
nterests & Experiences			
Please tell us about yourse	If and why you want to serve.		
	serving on a board or commission?		
	-		
		/	

application-Susan_Lunin.pdf

Upload a Resume

#324-20 [\]

Susan Lunin 22 Shaw St. Newton, MA Newton, MA 02459

Dear Mayor Fuller,

This letter serves as my request that I be reappointed for an additional 2-year term for Newton's Conservation Commission.

The relevant portions of my resume are attached for your review.

I look forward to hearing from you at your convenience and am available to answer any questions, if necessary.

Sincerely,

Jusan H. Furin

Susan H. Lunin 22 Shaw Street Newton, MA 02465

Objective:

Mayoral reappointment to the Newton Conservation Commission

Qualifications:

- Effective service on Newton Conservation Commission since May, 2001
 - o Secretary, 2004-2008
 - o Currently Vice- chairman
 - o Currently serving on subcommittee for open space
 - Currently serving as CPC representative from Conservation Commission
- Resident of Newton, MA since 1974
- Syracuse University, B.S. geology. 1968
- Boston State College, M.A. education, 1969

Employment:

- 1969-1973 Full time middle school earth science teacher in Newton, MA
- 1979-2005 Full time middle school science teacher in Brookline, MA
- 2005-2010 Part time middle school science teacher at Jewish Community Day School in Watertown, MA
- 2011-2012 Part time middle school science teacher at Rashi in Dedham MA

Additional Skills:

- Coordinating, organizing, directing and presenting extracurricular student science events for town wide participation. (Science Olympics and Science Fests)
- Mentoring undergraduate science student teachers and graduate interns as well as mature "change of career" students.
- Experience working in Critical Friends Groups, a method to create collaborative professional development in order to look reflectively at practice.

Other volunteer experience:

- Newton Food Pantry (1998-2006)
- Charles River Cleanup Boat (2005-present)
- Temple Shalom Garden Club, President 2011-present)

Personal Interests:

Maintaining and preserving open space in Newton

Educating and bringing awareness of environmental changes facing Newton residents and how they can take a positive response



Ruthanne Fuller Mayor

City of Newton, Massachusetts

Office of the Mayor

Telephone (617) 796-1100 Fax (617) 796-1113 TDD/TTY (617) 796-1089 Email rfuller@newtonma.gov

#325-20

Honorable City Council Newton City Hall 1000 Commonwealth Avenue Newton, MA 02459 RECEIVED Newton City Clerk 2020 JUL 23 PH L: I David A. Olson, CMC Newton, MA 02459

To the Honorable City Councilors:

I am pleased to reappoint Kathryn Cade of 195 Islington Road, Auburndale as a full member of the Conservation Commission. Her term of office shall expire on July 31, 2023 and her appointment is subject to your confirmation.

Thank you for your attention to this matter.

Warmly,

Fuller

Ruthanne Fuller Mayor

Kathryn E. Cade

Ms. Cade, a retired investment banker, has served as trustee and in leadership roles for a number of nonprofit health and human service organizations, including the Dimock Community Health Center and the Judge Baker Children's Center. She currently serves as Vice Chair of the Board of Trustees of The Carter Center in Atlanta, Georgia and as Co-Chair of the Advisory Board of the Rosalynn Carter Institute for Caregiving at Georgia Southwestern State University. She is also a member of the Audit Committee of Historic New England.

Ms. Cade began her professional career working for the American Association for the Advancement of Science, the largest professional scientific organization in the country. She then joined WNET-TV in New York, where she produced health and science documentaries. In 1976 she joined the presidential campaign staff of then candidate Jimmy Carter. She went on to serve as Director of Projects for Rosalynn Carter from 1977-81, where she led a new staff office in The White House created by Mrs. Carter to support the first lady's work in mental health, aging, women's rights and refugee relief.

After receiving an MBA from the Yale School of Management, Ms. Cade spent more than twenty years at a major regional bank in Boston, where she managed several trading businesses and then became chief of staff to the president of the bank.

Ms. Cade has had a longstanding interest in environmental issues and conservation causes, supporting a number of conservation organizations. Since moving to the Islington Peninsula in Newton in 2013, she has become actively involved in the control of invasive weeds in the lakes district of the Charles River. She is a member of CRWA and on the steering committee for CANOE, a citizen's group established to partner with CRWA in engaging citizens in the clean-up of this part of the Charles. She also serves as the coordinator for Save the Cove, another citizen's effort to preserve and protect Ware's Cove.

Ms. Cade holds a BA in History and Science from Harvard University.

Newton, MA Boards & Commissions

Application Form

E.	Cade		
Middle Initial	Last Name		
		Suite or Apt	
			00/00
n mil an 19 - An 29 an Ann			02466
		State	Postal Code
		en de la marce en la dela contra de la deservación de la contra d de la contra de la co	
Altornato Phono		nh na haran ana ang ang ang ang ang ang ang ang a	
Alternate i none			
	t Banker	and an	
Job Thie			
like to apply for?	?	· · ·	
ubmitted			
	Middle Initial Middle Initial Alternate Phone Investmen Job Title	Middle Initial Last Name Alternate Phone Investment Banker Job Title Iike to apply for?	Middle Initial Last Name Suite or Apt MA State Alternate Phone Investment Banker Job Title like to apply for?

Interests & Experiences

Please tell us about yourself and why you want to serve.

Why are you interested in serving on a board or commission?

I presently serve as a member of the Conservation Commission. I first became aware of the Commission's responsibilities when I had to obtain approval to do work on my property, which is subject to Commission regulation. Having served in government myself, I have a longstanding interest in how government can best serve the interests of its citizens. I am especially concerned about environmental issues and environmental regulation. Executing these responsibilities well is key to garnering citizen support for efforts to preserve and protect the environment. Finally, now that I live on the Charles I realize how precious this natural resource is to not only the citizens of Newton but also the broader community who use the river every day. I want to do my part to ensure the river and the other natural resources in the city receive all he protection the law allows. I have learned a great deal in the last three years as a full member of the Commission and want to continue to serve for another term.

KEC_bio.docx

Upload a Resume



Ruthanne Fuller Mayor

City of Newton, Massachusetts

Office of the Mayor

#326-20

Telephone (617) 796-1100 Fax (617) 796-1113 TDD/TTY (617) 796-1089 Email rfuller@newtonma.gov

May 13, 2020

David A. Olson, CMC

23

PM L:

Newton City Clerk

REC

Newton, MA 02459

Honorable City Council Newton City Hall 1000 Commonwealth Avenue Newton, MA 02459

To the Honorable City Councilors:

I am pleased to reappoint Judith Hepburn of 132 Stanley Road, Waban as a full member of the Conservation Commission. Her term of office shall expire on May 31, 2022 and her appointment is subject to your confirmation.

Thank you for your attention to this matter.

Warmly,

uller

Ruthanne Fuller Mayor

1000 Commonwealth Avenue Newton, Massachusetts 02459 www.newtonma.gov

#326-20

Newton, MA Boards & Commissions

Submit Date: May 12, 2020

Application Form

•

Þ

Judith		Hepburn		
First Name	Middle Initial	Last Name		
Email Address				
		,		
132 Stanley Road				
Home Address			Suite or Apt	
Newton			MA	02468
City			State	Postal Code
Jity			Claire	
What Ward do you live in	?			
✓ Ward 5			-	
Primary Phone	Alternate Phone			
Retired	Professor	of Geology @ BC		
Employer	Job Title			
· · · · · · · · · · · · · · · · · · ·			,	
Which Boards would you	like to apply for	?		
		· · · · · · · · · · · · · · · · · · ·		
Conservation Commission: A				
Farm Commission: Appointe	d			

Please tell us about yourself and why you want to serve.

Why are you interested in serving on a board or commission?

Hepburn.05.01.20.pdf

Upload a Resume

#326-20

May 1, 2020

Mayor Ruth Fuller 1000 Commonwealth Ave. Newton, MA 02459

Dear Mayor Fuller,

I have been serving as a member of the Conservation Commission since 2008 and was an associate for several years prior to that. As my current term is soon ending, I would like to be reappointed to serve again for another 2-year term.

As a retired professional geologist, my résumé has not changed since my last reappointment.

I look forward to hearing from you, and the best to you as you lead the City of Newton through this very difficult time.

Sincerely,

Judith R. Heptren

Judy Hepburn 132 Stanley Rd. Newton, MA 02468



Ruthanne Fuller Mayor

City of Newton, Massachusetts

Office of the Mayor

Telephone (617) 796-1100 Fax (617) 796-1113 TDD/TTY (617) 796-1089

Email rfuller@newtonma.gov

Honorable City Council Newton City Hall 1000 Commonwealth Avenue Newton, MA 02459 Newton, City Clerk Mewton, City Clerk 2013 JUL 23 PM 4: 17 20 Avid A. Olson, CMC Newton, MA 02459

To the Honorable City Councilors:

I am pleased to reappoint Ellen Katz of 31 Williams Street, Newton Upper Falls as a full member of the Conservation Commission. Her term of office shall expire on May 31, 2022 and her appointment is subject to your confirmation.

Thank you for your attention to this matter.

Warmly,

nne Fuller

Ruthanne Fuller Mayor

#327-20

Application Form

.

Profile			
Ellen	Katz		
First Name	Middle Initial Last Name		
Email Address			
31 Williams Street		Quilta au Art	
Home Address		Suite or Apt	
Newton Upper Falls		MA	02464
City		State	Postal Code
What Ward do you live in	?		
☑ Ward 5			
	Home:		
Primary Phone	Alternate Phone		
Retired	Architect		
Employer	Job Title		
Which Decide would you	like to omnity for 0		
Which Boards would you	like to apply for ?		
Conservation Commission: S	ubmitted		
	ubmitted		
	· · · · · · · · · · · · · · · · · · ·		

Interests & Experiences

Please tell us about yourself and why you want to serve.

Why are you interested in serving on a board or commission?

31 Williams St. Newton Upper Falls MA 02464 The Honorable Ruthanne Fuller Mayor, City of Newton 1000 Commonwealth Ave. Newton MA 02459 Dear Mayor Fuller: I am applying to be re-appointed to the Conservation Commission. When I was originally appointed three years ago, late Councilor Brian Yates commented that I may be the first Commissioner to serve who is resident in Upper Falls. In addition to bringing some geographic diversity to the Commission, my husband and I are volunteer stewards for the city-owned Charles River Pathway, aka the Riverwalk. As a member of the Commission, I have attended yearly gatherings of the Massachusetts Association of Conservation Commissions and found the many workshops I've taken invaluable. After learning about vernal pools at one of the workshops, I found these resources were not located on Newton's GIS database and was able to contact the appropriate state agency, which sent the data to Newton's IT folks. So now both certified and potential vernal pools are mapped in the city's system. I've also authored or co-authored two articles printed in the newsletter of the Newton Conservators, including an introduction to the regulations which govern Newton's privately-owned golf courses: https://newtonconservators.org/wp-content/uploads/2020/02/Newsletter-2020-Spring.pdf Kindly note that I am requesting a two-year term, instead of the standard three-year term. Due to the fact that the terms of five commissioners expire on the same date, it was decided that re-appointments should have varied term lengths. The entire City of Newton is a watershed for the Charles River; the thoughtful implementation of wetlands regulations will help prevent environmental degradation which would have negative consequences for anyone living or working in Newton. Sincerely, Ellen J. Katz Cc: Jennifer Steel

Conservation_Commission_-

Katz Ellen.pdf

31 Williams St. Newton Upper Falls MA 02464

Mayor Setti Warren City of Newton 1000 Commonwealth Ave. Newton MA 02459

April 2, 2017

e . . 4

Dear Mayor Warren:

I would like to be considered for a position in the Conservation Commission. It has come to my attention that there may be several openings on the commission this year. Timely action in response to any vacancies which arise will ensure a quorum on this key commission.

A 29-year resident of Newton, I have volunteered in one capacity or another since being a room parent at Cabot School in 1993-4. Perhaps most notably, working with Newton North High School parents including Marcia Herrmann, I raised over \$20,000 for the music department over a five-year period of time and, after undergoing a CORI background check, served as the chaperone for Senior District Music auditions. Recently, I was privileged to contribute to a zoning task force round table for design and building professionals.

As my resume illustrates, my skills include:

Analytic review of plans, elevations and other construction documents Experience with construction methods and materials, including site work Knowledge of native plant material

Knowledge of land use regulations, and state and local codes, including accessibility

With my husband, I serve as a volunteer Newton conservation land steward. A copy of one of our reports, published in the Newton Conservators newsletter, is attached. We are long-time member of the Massachusetts Audubon Society, support the Charles River Watershed Association and the Newton Conservators. In addition, my husband and I recently completed a design-sensitive installation of 28 solar panels on our historic home.

I note with interest that, of the current members on the commission, no one seems to live in Newton Upper Falls; geographic diversity is important as the commission serves every village of Newton. I feel it is important that, while of course any commission in Newton must ensure compliance with state and local codes and regulations, we should always treat our fellow citizens with courtesy and respect.



In addition to my commitment to the regular duties of the commission members, I would like to pursue one of my personal passions and provide increased opportunities for Newton's young people to engage with the natural world. When my children were young, we car-pooled with other like-minded parents to programs at the New England Aquarium and Mass Audubon's Drumlin Farm. Newton is underserved in the area of flexible, dedicated facilities for outdoor nature educational programs.

There may be opportunities at Kennard Park, for example, which has room for programs (and parking) and a variety of habitats - meadow, woods, etc. – for study. There may also be possibilities with regard to the ultimate disposition of the former Mishkan Tefila site. Recently, my husband and I enjoyed a guided walk to a vernal pool in the Webster Conservation area; our large group included many children who were able to (gently) handle and study eastern-red back salamanders.

A good model for a suburban wildlife education center is Habitat, Mass Audubon's sanctuary in Belmont, which I support, and where I continue my own education.

Kindly review the attached professional resume and thank you for your consideration and for all your efforts on behalf of Newton's citizens.

Sincerely,

Ellen J. Katz

Enc. Professional resume Volunteer steward report ELLEN JANE KATZ **Registered Architect** 31 Williams St. Newton MA 02464

Employment 1990-2005 (retirement)

ELLEN JANE KATZ ASSOCIATES

Newton MA

Boston MA

Principal, architectural firm specializing in residential additions, renovations and interiors.

Preparation of construction documents, furnishing plans, sketches and schedules. Design/selection of lighting, floor and wall finishes, casework, upholstery and other textiles, window treatments and other furnishings. Coordinate work of associated structural and mechanical engineers and landscape architects. Contractor referral and bid review. Observation of construction/installation.

ADAPTIVE ENVIRONMENTS CENTER Boston MA Project Designer for DCPO study design of renovation of DMH facility for cognitively-challenged residents (est. cost \$750,000). Analyzed existing conditions, prepared schematic design and outline specifications for elevator additions, accessible ramped entries and bathroom retrofit.

Project Manager for Design for Access, a manual of acceptable practice to assist designers in achieving compliance with the Massachusetts Architectural Access Board regulations. Researched and developed book concept, wrote and edited text, mockedup illustrations. Supervised production staff. Project jointly commissioned by the Division of Capital Planning and Operations and the Office of Handicapped Affairs.

As Design Associate, prepared: construction documents for residential vertical lift installation, schematic elevator/entrance for the French Library in Boston, report Access in Historic Districts for the Back Bay Architectural Commission, and performed design compliance review for public and commercial clients.

DESIGN GUILD

Designer/draftsman at design-oriented architecture firm. Prepared proposals, schematic designs, contract documents, did construction observation and client presentations. Projects included residential renovations with budgets from \$75,000 to \$300,000 and a daycare center in Roxbury MA. Supervised drafters and modelmakers.

LAB OF ARCHITECTURE AND PLANNING, MIT Cambridge MA Researched, wrote and prepared drawings for study of urban planning in the Boston Back Bay historic district during the past twenty-five years. Presented paper and display at the 19th annual conference of the International Society of City and Regional Planners (ISoCARP), Amsterdam, August 1983.

> WILLIAM L. PORTER, INC. Concord MA Consultant to the Neighbors of Post Office Square. Researched, wrote and prepared for publication an illustrated booklet, A History of Post Office Square.

LOUIS SAUER ASSOCIATES

Philadelphia PA Prepared working drawings, planning studies, landscape plans and details for marketrate 100-unit townhouse project in Baltimore MD.

1987-89

1985-86

1983, Summer

1982, Summer

1978-79

Awards, Publications	1990 Progressive Architecture Citation for <i>Design for Access</i> 1988 DCPO award for <i>Design for Access</i> .				
	<i>Boston Magazine</i> , February 1988. House addition published in article on home renovation.				
Education	Massachusetts Institute of Technology Master of Architecture.	Cambridge MA			
	Thesis on the construction and cultural significance of the Bunker Hill Monument.				
	Bachelor of Science.				
	Attended Wellesley College, 1974-76, before transferring to	MIT.			

Additional coursework in horticulture at the Arnold Arboretum.

References available upon request.